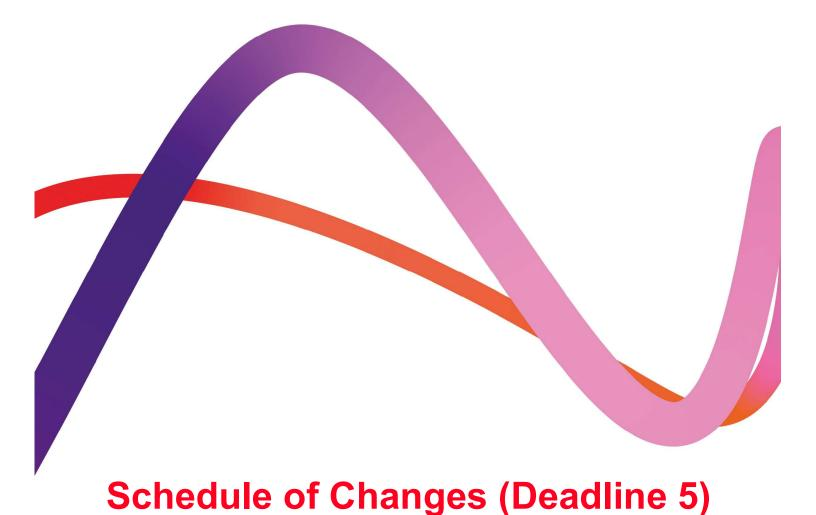
Medworth Energy from Waste Combined Heat and Power Facility

PINS ref. EN010110

Document Reference: Vol 9.20

Revision: 5.0 Deadline 5 June 2023





We inspire with energy.



Contents

1.	Introduction	2
1.1	Purpose of the Document	2
2.	Schedule of Changes	3
	Table 2.1 Schedule of Changes Table 2.2 Schedule of Changes to Draft Development Consent Order (Volume 3.1) [APP-013] submitted at Deadline Deadline 3 [REP3-007]	1 and 4



1. Introduction

1.1 Purpose of the Document

- This document sets out the changes made to documents submitted with the original Development Consent Order (DCO) Application for the Medworth Energy from Waste (EfW) Combined Heat and Power (CHP) Facilty and subsequent submission, including Examination Deadlines.
- This version (revision 5.0) of the Document sets out changes to documents submitted at Deadline 5 (16 June 2023). Table 2.1 summarises the changes made to all submitted documents with the exception of the Draft DCO. Changes to this document are set out in Table 2.2.



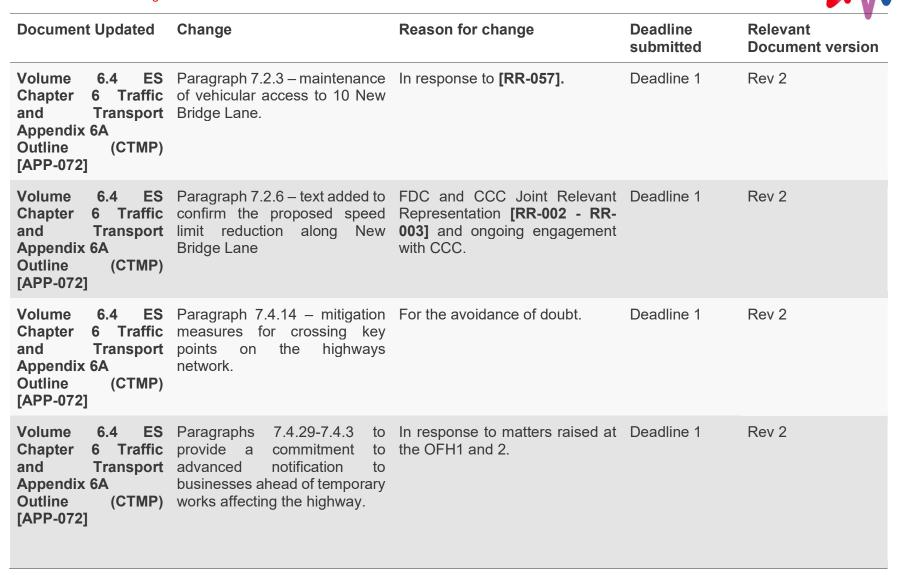
2. Schedule of Changes

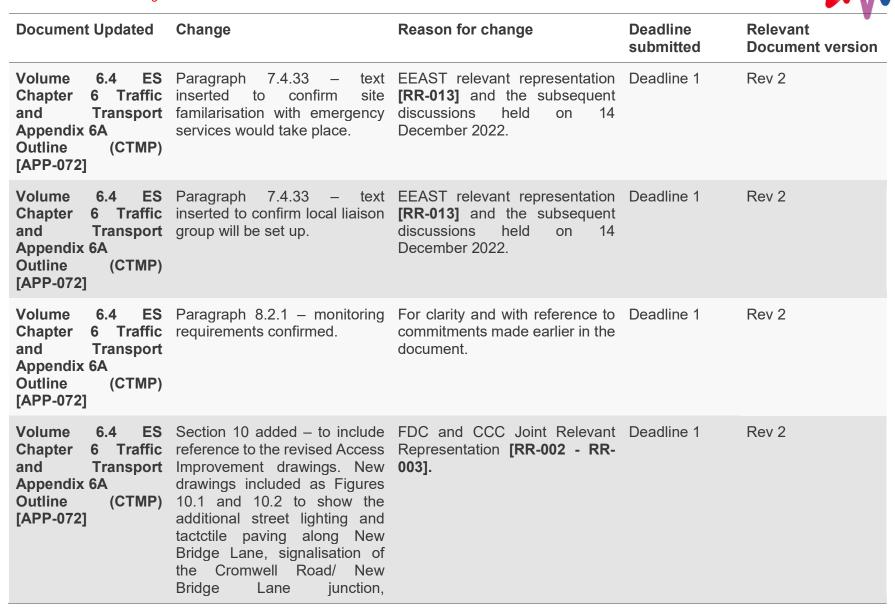
Table 2.1 Schedule of Changes

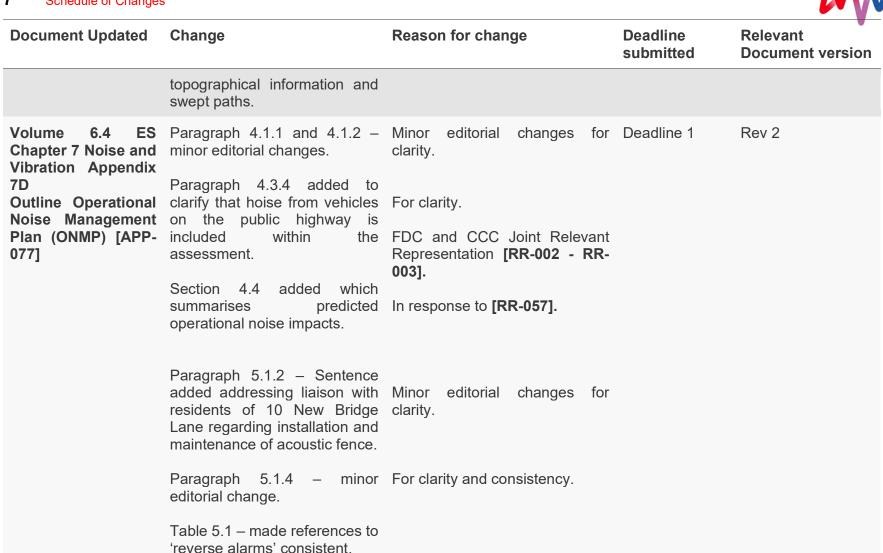
Document Updated	Change	Reason for change	Deadline submitted	Relevant Document version			
Deadline 1 (10 March	Deadline 1 (10 March 2023)						
2.4 Access and Public Rights of Way Plan [AS-005]	information provided by CCC	FDC and CCC Joint Relevant Representation [RR-002 - RR-003] and ongoing engagement with CCC.	Deadline 1	Rev 3			
Description of the Proposed Development	- iv - Figures updated to	FDC and CCC Joint Relevant Representation [RR-002 - RR-003] and ongoing engagement with CCC.	Deadline 1	Rev 2			
Chapter 6 Traffic	clarity of the approximate	FDC and CCC Joint Relevant Representation [RR-002 - RR-003] and ongoing engagement with CCC.	Deadline 1	Rev 2			

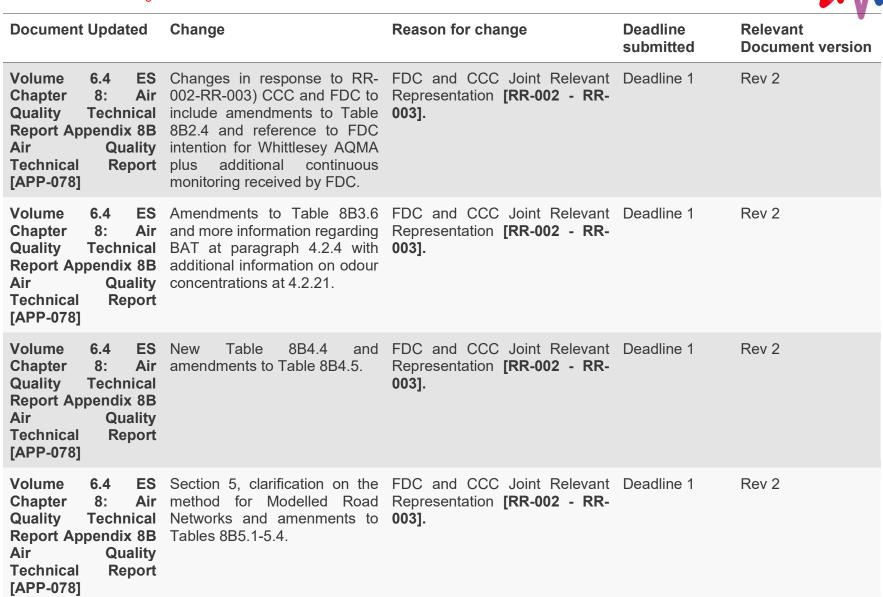
4

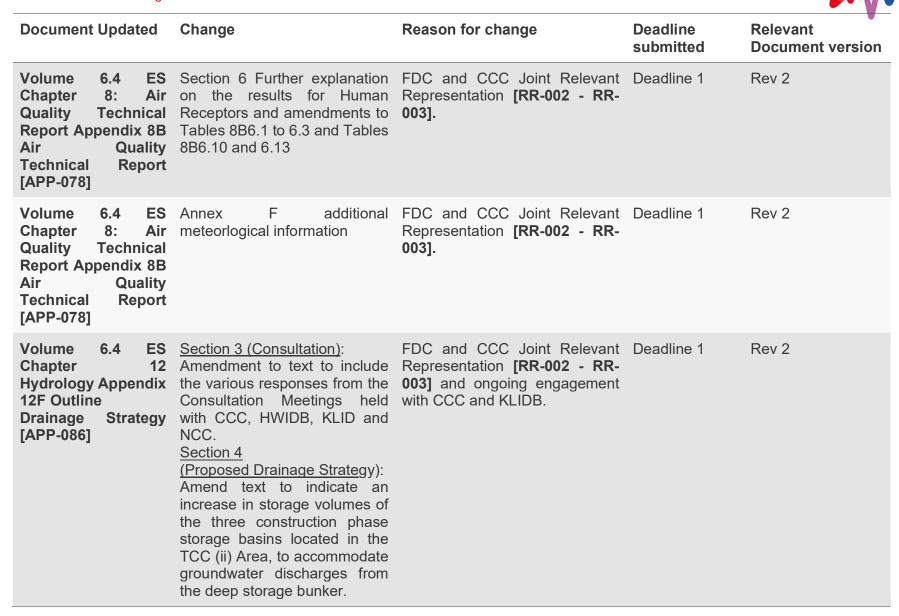
Document Updated	Change	Reason for change	Deadline submitted	Relevant Document version
Management Plan (CTMP) [APP-072]				
	Section 4.9 - text added to	FDC and CCC Joint Relevant Representation [RR-002 - RR-003] and ongoing engagement with CCC.	Deadline 1	Rev 2
•	restrictions. Confirmation of the restructions to be applied to the routing of construction traffic	0	Deadline 1	Rev 2
	include for works in the highway with a new Section 6.3 to confirm the procedure to be	FDC and CCC Joint Relevant Representation [RR-002 - RR-003] and ongoing engagement with CCC.	Deadline 1	Rev 2











Document Updated	Change	Reason for change	Deadline submitted	Relevant Document version
	Addition of text to indicate that 0.5m high temporary earth bunds to be provided around the EFW and TCC(I) construction phase areas to prevent flooding of surface water in the event of a failure of the pumping stations. Addition of text to state that the frequency for the replacement of straw bales to safeguard against pollution control, to be agreed with the Environment Agency. Section 4.4 (Walsoken Substation Drainage Strategy) Amendment to text to state that the location of discharge from the Walsoken Substation to be agreed with KLIDB, post DCO consent once infiltration testing and a topographical/ditch walkover survey has been undertaken. Text to indicate substation runoff outfall discharge rates and attenuation volumes for Construction and Operational phases have been updated.			

Document Updated	Change	Reason for change	Deadline submitted	Relevant Document version
	Section 6 (Summary) Minor amendments to the text to reflect the amendments to the Walsoken Substation and frequency for the replacement of straw bales text. Figure 4.1 Amendment of 0.5m high earth bund around the perimeter of the northern Efw area and TCC (i). Increase storage capacity of 3 No attenuation basins in TCC (ii).			
Flood Emergency	Paragraph 2.1.3, Table 5.1 - emergency planners to be notified of any residual risks.	Environment Agency (EA) Relevant Representation [RR-014].	Deadline 1	Rev 2
9		FDC and CCC Joint Relevant Representation [RR-002 - RR-003].	Deadline 1	Rev 2
Volume 7.11 Outline Odour Management Plan [APP-102]		FDC and CCC Joint Relevant Representation [RR-002 - RR-003].	Deadline 1	Rev 2

Document Updated	Change	Reason for change	Deadline submitted	Relevant Document version
Volume 7.12 Outline Construction Environmental Management Plan (CEMP) [APP-103]	Paragraph 1.5.4 – reference to 'local' deleted on the matter of 'relevant planning authorities'.	For precision.	Deadline 1	Rev 2
Volume 7.12 Outline CEMP [APP-103]	reference to liaison meetings with businesses and relevant statutory parties. Paragraph 3.5.21 – Establishment of local liaison group with host authorities, relevant statutory bodies and	December 2022. Response to relevant representations and comments	Deadline 1	Rev 2
Volume 7.12 Outline CEMP [APP-103]	measures to mitigate non-road mobile machinery (NRMM)	Fenland District Council (FDC) and Cambridgeshire County Council (CCC) Joint Relevant Representation [RR-002 - RR-003].	Deadline 1	Rev 2
Volume 7.12 Outline CEMP [APP-103]	information on the scope of the detailed CEMP to be submitted	Fenland District Council (FDC) and Cambridgeshire County Council (CCC) Joint Relevant Representation [RR-002 - RR-003].	Deadline 1	Rev 2

Document Updated	Change	Reason for change	Deadline submitted	Relevant Document version
Volume 7.12 Outline CEMP [APP-103]	J 1	FDC and CCC Joint Relevant Representation [RR-002 - RR-003].	Deadline 1	Rev 2
Volume 7.12 Outline CEMP [APP-103]	inclusion of a reference to a	FDC and CCC Joint Relevant Representation [RR-002 - RR-003].	Deadline 1	Rev 2
Volume 7.12 Outline CEMP – Appendix A Outline Dust Management Plan [APP-103]	Tile of document changed from 'Dust Mitigation Measures'	ExA Question AQHH.1.14	Deadline 1	Rev 2
CEMP - Appendix B	as a pollution prevention	Relevant Representation [RR-	Deadline 1	Rev 2

Document Updated	Change	Reason for change	Deadline submitted	Relevant Document version
CEMP – Appendix B	0 1	FDC and CCC Joint Relevant Representation [RR-002 - RR-003].	Deadline 1	Rev 2
Volume 7.12 Outline CEMP – Appendix B OWMP [APP-103]	Removal of reference to four non-IDB crossings throughout the OWMP.	To differentiate between IDB and non-IDB drains.	Deadline 1	Rev 2
Volume 7.12 Outline CEMP – Appendix B OWMP [APP-103]		Environment Agency (EA) Relevant Representation [RR-014].	Deadline 1	Rev 2
Volume 7.12 Outline CEMP – Appendix B OWMP [APP-103]	Paragraph 3.3.5 – additional measures relating to soils and provision of filter strips added.		Deadline 1	Rev 2
Volume 7.12 Outline CEMP – Appendix B OWMP [APP-103]		Environment Agency (EA) Relevant Representation [RR-014].	Deadline 1	Rev 2
Volume 7.12 Outline CEMP – Appendix F Outline Construction Noise and Vibration Management Plan [APP-103]	Section 1 – minor editorial changes	Minor editorial changes for clarity, and to amend reference to relevant legislation.	Deadline 1	Rev 2

Document Updated	Change	Reason for change	Deadline submitted	Relevant Document version
		FDC and CCC Joint Relevant Representation [RR-002 - RR-003].		
	Section 3 – editorial changes.	Editorial changes for clarity, and to reiterate need to update the document prior to commencement of construction.		
	Section 6 – minor editorial changes.	For clarity and consistency with amended Section 1.		
Operational Traffic		EEAST relevant representation [RR-013] and the subsequent discussions held on 14 December 2022.	Deadline 1	Rev 2
Deadline 2 (24 March	2023)			
	Plan (Rev 1) has been	At the request of the ExA in response to ExQ1 HE.1.1 [PD-008].	Deadline 2	Rev 1

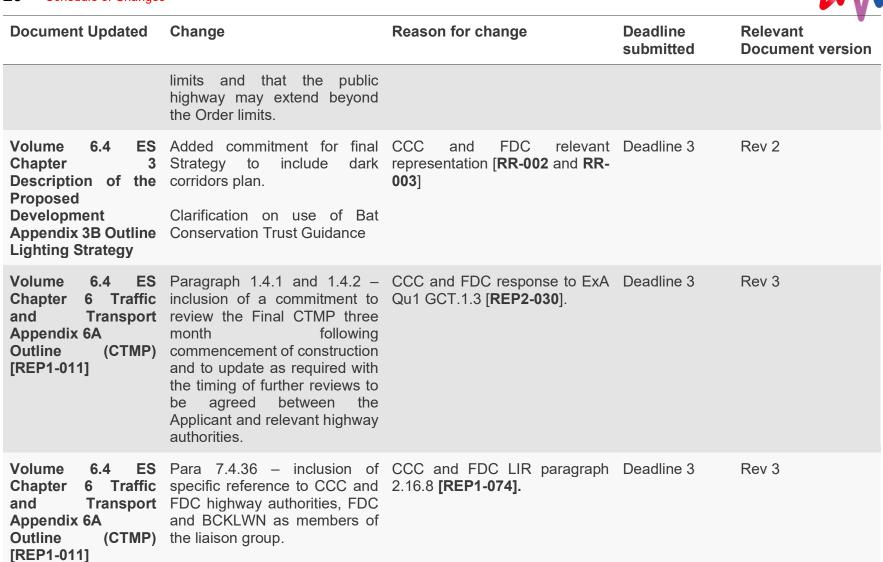
Document Updated	Change	Reason for change	Deadline submitted	Relevant Document version
3.14 Outline Landscape and		At the request of the ExA in response to ExQ1 BIO1.2 [PD-008].	Deadline 2	Rev 2
Volume 6.3 ES Chapter 9 Landscape and Visual Figures 9.33 to 9.39 [APP-060]	Updated to include a missing visualisation from Figure 9.39a-b (Viewpoint 23).	·	Deadline 2	Rev 2
Environmental Statement - Chapter 8 - Air Quality Appendix 8B - Air	traffic emissions (NO ₂ , PM ₁₀		Deadline 2	Rev 3
Volume 6.4 ES Chapter 9 Landscape and Visual Appendices [APP-079]		To present a complete document, as highlighted in ExQ1 LV.1.3 [PD-008].	Deadline 2	Rev 2
	Updated document to reflect recent changes in Government	To present the most up to date position in terms of fuel	Deadline 2	Rev 2

Document Updated	Change	Reason for change	Deadline submitted	Relevant Document version
Assessment [APP 094]	. ,	availability and to respond to comments received in the relevant representations.		
	Updated document to reflect latest available published data sets as follows: 1. Defra Local Authority Collected Waste Statistics, 2019/20/21. 2. Waste Data Interrogator (WDI) EWC chapters 19 and 20; Waste Received			
	201921 (published January 2023). 3. WasteDataFlow (WDF), 2019/20/21 (Q100 data). 4. EA data 'Remaining landfill capacity:			
	England as at end 201921' (published January 2023). 5. UK Statistics on Waste,			
	Defra (published May 2022 update). 6. UK Energy from Waste Statistics - 20210, Tolvik			



Document Updated	Change	Reason for change	Deadline submitted	Relevant Document version
	Consulting Ltd (May 2022). 7. Overview of Statistics for RDF Export from England, Footprint Services (November 2022).			
	Updated document to reflect updated Waste Local Plan evidence bases in the following Waste Planning Authroities: 1. Bedford City Council 2. Central Bedfordshire Council 3. Luton Borough Council 4. Hertfordshire Council 5. Norfolk County Council 6. Leicestershire County Council 7. Northamptonshire County Council 8. Rutland County Council			
	Updated document to include consideration of Mechanical Biological Treatment (MBT) capacity.			

Document Updated	Change	Reason for change	Deadline submitted	Relevant Document version
	Updated document to consider Sustainable Aviation Fuel (SAF) projects.			
Volume 7.10 Outline Fire Prevention Plan [APP-101]	•	To align with the updated Outline Fire Prevention Plan submitted as part of the Environmental Permit application.		Rev 2
Deadline 3 (25 April 2	023)			
Volume 2.2 Land Plans [REP1-004]	Updated in response to comments raised by CCC regarding its statutory responsibility for the surface rights over parcels 12s and 16s such that two new plots created 16/1a(ii) and 16/1b(i).	CCC and FDC response to the ExA's EXQ1 [REP2-030].	Deadline 3	Rev 4
Volume 2.3 Works Plans [APP-007]	Additional sheets included with Sheet 1, Sheet 1i-iv to split out Work Areas 4A, 6B and 4 for clarity	ExA Request ISH2	Deadline 3	Rev 2
and Public Rights of	Note added to Key to clarify that the Streets shown as being maintained at public expenses extend only to public highway as it exists within the Order		Deadline 3	Rev 4



Document Updated	Change	Reason for change	Deadline submitted	Relevant Document version
Chapter 6 Traffic and Transport Appendix 6A	inclusion of specific reference to Non Motorised Users, to the potential for short-term closures	CCC and FDC LIR paragraph 2.14.4 and 2.16.8 [REP1-074].	Deadline 3	Rev 3
Chapter 6 Traffic	Paragraph 7.4.8 – additional paragraph to confirm that the Applicant, with the agreement of Network Rail, will retain/reposition/provide a sign setting out the rights of access applicable to NMUs at the point that New Bridge Lane crosses the Disused March to Wisbech Railway.	CCC and FDC LIR paragraph 2.4.3 [REP1-074].	Deadline 3	Rev 3
	Additional drawings, Figures 9.2ii to show swept path of vehicle leaving New Bridge	CCC and FDC LIR paragraph 2.7.32 and 2.7.34 [REP1-074].	Deadline 3	Rev 3

Document Updated	Change	Reason for change	Deadline submitted	Relevant Document version
Appendix 6A	Lane. Also Figure 10.3i – ii to show outline design for construction accesses into the CHP Connection Corridor from Weasenham Lane and accompanying swept path.			
Chapter 7 Noise and	intention to purchase 9 New Bridge Lane updated to confirm		Deadline 3	Rev 3
Chapter 7 Noise and Vibration Appendix 7D Outline	New paragraphs 1.4.8 and 1.4.9 to proved a commitment to the preparation of an Operational Noise and Vibration Management Plan for the Walsoken Substation.	KLWN Relevant Representation [REP2-028].	Deadline 3	Rev 3
Volume 6.4 ES Chapter 11 Biodiversity		CCC and FDC LIR paragraph 7.3.22 [REP1-074].	Deadline 3	Rev 3

Document Updated	Change	Reason for change	Deadline submitted	Relevant Document version
1.1.	Reference to revised draft NPS added. Clarification for use of Metric 3.0 added in paragraphs 1.5.8 to 1.5.10.			
Volume 7.7 Outline LEMP [APP-098]	Paragraph 2.1.32 – clarification on the SUDs features to state they will include a permanent attenuation pond and temporarily wet swale.	Applicant meeting with host authorities, 31 March 2023.		
Volume 7.7 Outline LEMP [APP-098]	Paragraph 3.2.6 – additional text providing a commitment to protect trees to be retained with fencing in accordance with the BS 5837 (2012) and if required, other detailed measures set out in an Arboricultural Method Statement submitted as part of the Final LEMP.	For consistency with the Outline CEMP [REP1-024].	Deadline 3	Rev 3
Volume 7.7 Outline LEMP [APP-098]	Paragraph 3.2.24 – clarification on the seeding proposed to the swale and permanent attenuation pond with reference also made to open water.	Applicant meeting with host authorities, 31 March 2023.	Deadline 3	Rev 3
Volume 7.7 Outline LEMP [APP-098]	New paragraphs 3.2.38-3.2.41 to provide more information on the habitats proposed for water voles.	Applicant meeting with host authorities, 31 March 2023.	Deadline 3	Rev 3

Document Updated	Change	Reason for change	Deadline submitted	Relevant Document version
Volume 7.12 Outline CEMP [REP1-024]	a commitment to employing a	To ensure that there is a local point of contact available during the construction phase.	Deadline 3	Rev 3
Volume 7.12 Outline CEMP [REP1-024]	Paragraph 5.8.2 – specific reference to Non Motorised Users (NMUs) in connection with the erection of a temporary 2.4m high solid fence across frontage of New Bridge Lane.	Representation [REP2-033]	Deadline 3	Rev 3
Volume 7.12 Outline CEMP [REP1-024]	0 1	CCC and FDC Comments on the Applicant's D1 Submissions (Outline CEMP) [REP2-031].	Deadline 3	Rev 3
Volume 7.12 Outline CEMP [REP1-024]	Paragraph 15.12.4 – text added to confirm that additional Phase 2 geoenvironmental ground investigation will take place ahead of commencement of construction.	Hydrogeology and Contaminated Land (Volume	Deadline 3	Rev 3
Volume 7.12 Outline CEMP – Appendix D Ecological Mitigation Strategy (REP1-024)		CCC and FDC Comments on the Applicant's D1 Submissions (Outline CEMP) [REP2-031].	Deadline 3	Rev 3

Document Updated	Change	Reason for change	Deadline submitted	Relevant Document version
Volume 7.12 Outline CEMP – Appendix D Ecological Mitigation Strategy (REP1-024)	expansion of the actions to be taken if evidence of water vole is recorded during pre-works survey or at any time during the works to include the	(Outline CEMP) [REP2-031]. Comments upon the Applicant's Comments on the Relevant Representations – Part 1 Local Authorities and 3(a) Statutory	Deadline 3	Rev 3
Volume 7.15 Outline Operational Traffic Management Plan [REP1-026]	New subsection 2.6 added to recognise that non motorised users (NMUs) will continue to pass along New Bridge Lane during the operation of the efW CHP Facility and the measures to be maintained to mitigate the potential for conflict	CCC and FDC Comments on the Applicant's D1 Submissions (Outline OTMP) [REP2-031].	Deadline 3	Rev 3
Operational Traffic	Paragraph 2.6.3 - additional paragraph to confirm that the Applicant, with the agreement of Network Rail, will	CCC and FDC LIR paragraph 2.4.3 [REP1-074].	Deadline 3	Rev 3

Change	Reason for ch	ange		Deadline submitted	Relevant Document version
retain/reposition/provide a sign setting out the rights of access applicable to NMUs at the point that New Bridge Lane crosses the Disued March to Wisbech Railway during operation.					
0 1		paragraph	9.43	Deadline 3	Rev 2
•		paragraph	9.43	Deadline 3	Rev 2
		paragraph	9.43	Deadline 3	Rev 2
	retain/reposition/provide a sign setting out the rights of access applicable to NMUs at the point that New Bridge Lane crosses the Disued March to Wisbech Railway during operation. Paragraph 2.1.5 inclusion of commitment by the Applicant ot share the information collected and the standard by which the data collection will adhere to. Paragraph 2.2.1 commitment to commence monitoring prior to the commencement of the authorised development. Section 2.3 - New bullet point to provide more information on the type of monitoring and particulate matter monitored. Section 2.4 - monitoring tubes to be in villages or other locations as may be approved	retain/reposition/provide a sign setting out the rights of access applicable to NMUs at the point that New Bridge Lane crosses the Disued March to Wisbech Railway during operation. Paragraph 2.1.5 inclusion of commitment by the Applicant ot share the information collected and the standard by which the data collection will adhere to. Paragraph 2.2.1 commitment to commence monitoring prior to the commencement of the authorised development. Section 2.3 - New bullet point to provide more information on the type of monitoring and particulate matter monitored. BKLWN LIR [REP1-064]. BKLWN LIR [REP1-064].	retain/reposition/provide a sign setting out the rights of access applicable to NMUs at the point that New Bridge Lane crosses the Disued March to Wisbech Railway during operation. Paragraph 2.1.5 inclusion of commitment by the Applicant ot share the information collected and the standard by which the data collection will adhere to. Paragraph 2.2.1 commitment to commence monitoring prior to the commencement of the authorised development. Section 2.3 - New bullet point to provide more information on the type of monitoring and particulate matter monitored. BKLWN LIR paragraph [REP1-064]. BKLWN LIR paragraph [REP1-064].	retain/reposition/provide a sign setting out the rights of access applicable to NMUs at the point that New Bridge Lane crosses the Disued March to Wisbech Railway during operation. Paragraph 2.1.5 inclusion of commitment by the Applicant ot share the information collected and the standard by which the data collection will adhere to. Paragraph 2.2.1 commitment to commence monitoring prior to the commencement of the authorised development. Section 2.3 - New bullet point to provide more information on the type of monitoring and particulate matter monitored. BKLWN LIR paragraph 9.43 [REP1-064]. BKLWN LIR paragraph 9.43 [REP1-064].	retain/reposition/provide a sign setting out the rights of access applicable to NMUs at the point that New Bridge Lane crosses the Disued March to Wisbech Railway during operation. Paragraph 2.1.5 inclusion of commitment by the Applicant ot share the information collected and the standard by which the data collection will adhere to. Paragraph 2.2.1 commitment to commence monitoring prior to the commencement of the authorised development. Section 2.3 - New bullet point to provide more information on the type of monitoring and particulate matter monitored. BKLWN LIR paragraph 9.43 Deadline 3 [REP1-064]. BKLWN LIR paragraph 9.43 Deadline 3 to be in villages or other locations as may be approved

Document Updated	Change	Reason for change	Deadline submitted	Relevant Document version
Deadline 4 (25 May 20)23)			
Volume 6.3 ES Chapter 12 Hydrology Figures [APP-064]	Updates to key to clarify status of waterbodies.	In response to discussions with the relevant Internal Drainage Boards	Deadline 4	Rev 2
	Weasenham Lane Pipe Bridge	In response to request from CCC (email dated 21/04/2023).	Deadline 4	Rev 4
Chapter 7 Noise and Vibration Appendix	to confirm that justification of the effectiveness of mitigation	In response to CCC / FDCs comments on the Applicant's response to the CCC / FDC Local Impact Report [REP3-044].	Deadline 4	Rev 3
	Paragraph 6.1.1 and 6.1.2 added and amended to state that local authority EHOs (as well as the EA) have a duty to investigate complaints.	Raised at ISH5.		

Document Updated	Change	Reason for change	Deadline submitted	Relevant Document version
	Paragraph 6.1.6 reference added, 'or relevant Local Authority'.			
Volume 7.12 Outline Construction Environmental Management Plan [REP3-023]	Paragraph 5.4.3 to refer to the monitoring of construction vibration with further detail provided within Appendix F.	Raised at ISH5.	Deadline 4	Rev 4
Volume 7.12 Outline Construction Environmental Management Plan Appendix F Noise and Vibration Management Plan [REP3-023]	confirm that justification of the effectiveness of mitigation will be provided to the relevant	In response to CCC / FDCs comments on the Applicant's response to the CCC / FDC Local Impact Report [REP3-044]. Raised at ISH5.	Deadline 4	Rev 4



Document Updated	Change	Reason for change	Deadline submitted	Relevant Document version
	vibration monitoring and actions to be taken.			
Volume 9.21 Outline Local Air Quality Monitoring Strategy [REP3-035]	Paragraph 2.1.7 to commit to a procedure for a competent person (e.g., member of the Institute of Air Quality Management (IAQM) or Chartered Institute of Environmental Health (CIEH)) to report and investigate exceedances and if attributed to the EfW CHP Facility, action to be taken to remedy the situation within an agreed timescale. Paragraph 2.3.1 to confirm that the equipment will include real time weather monitoring capabilities. Paragraph 2.4.2 to confirm that roadside monitoring locations may be selected in villages.	engagement with the Host	Deadline 4	Rev 3

-				
Document Updated	Change	Reason for change	Deadline submitted	Relevant Document version
Volume 12.4 Outline Decommissioning Plan	New document.	To provide a framework for the preparation of a decommissioning plan in accordance with a Requirement of the Draft Development Consent Order/	Deadline 4	Rev 1
Deadline 5 (16 June 2	023)			
Volume 2.3 Works Plan [REP3-004]	Reinstatement of information relating to main site (previously shown on Rev 1).	To correct an error on Rev 2 which inadvertently omitted information for the main EfW site on Sheet 1i of 4 previously shown on Rev 1.	Deadline 5	Rev 3
	Access A1 and 2 amended to reflect the extent of the public highway	To address comments made by Cambridgeshire County Council (CCC) at Deadline 4 relating to the position of the highway boundary on Weasenham Lane/extent of highway maintainable at the public expense along Weasenham Lane.	Deadline 5	Rev 5
	12.10 to clarify that discharge to watercourses, if required, would be subject to Byelaw 3	Drainage Board (KLIDB), to	Deadline 5	Rev 2

_				
Document Updated	Change	Reason for change	Deadline submitted	Relevant Document version
	Drainage Board. Adding a reference in Table	required to a watercourse within the relevant IDB districts and to confirm that appropriate treatment of any pumped water will be provided before discharge		
Volume 6.4 ES Chapter 3 Description of the Proposed Development Appendix 3B Outline Lighting Strategy [REP3-013]	illuminance' is substituted with	,	Deadline 5	Rev 3
Volume 6.4 ES Chapter 6 Traffic and Transport Appendix 6A Outline CTMP [REP4-006]	refer to PROWS and to specify those potentially affected. Paragraph 7.4.8 – reference to	terminology relating to public rights of way, to provide clarity on highway condition surveys, signage for NMUs at the former	Deadline 5	Rev 5

Document Updated	Change	Reason for change	Deadline submitted	Relevant Document version
	Railway to be provided to CCC for review and comment.	construction and the position of the highway boundary; and in relation to CCC's comments on the finalisation of detailed drawings for New Bridge Lane.		
	address the need or otherwise for highway condition surveys of any diversionary routes which construction traffic is instructed to use			
	Figure 10.1ix – new figure showing the New Bridge Lane cross-section and kerb design			
Chapter 7 Noise and	the 'relevant local authorities'	In response to comments made by CCC at Deadline 4, to clarify the role of local authorities and their duty to investigate noise complaints.	Deadline 5	Rev 4
	Paragraph 6.5.1 and 6.5.2 – reference to 'relevant local authority' added in the context of notification of unexpected, emergency or remedial works.			

Document Updated	Change	Reason for change	Deadline submitted	Relevant Document version
Volume 6.4 ES Chapter 11 Biodiversity Appendix 11M Biodiversity Net Gain [REP3-017]	Summary— consultant amended from Wood to WSP. New paragraph 3.3.7 and in Executive Summary to state that CCC and the Middle Level Commissioners have submitted representations requesting that	subsequent engagement, to clarify the role of local authorities in approving the BNG Strategy under requirement 6 of the Draft DCO and priorities in the delivery of BNG measures, including the targeting of off-site River Units for enhancing local water vole		Rev 4
	Annex C - paragraph 4.2.1 – added clarification regarding the role of the local authorities in approving the BNG Strategy under DCO Requirement 6. Amendments to paragraph 4.2.7 on prioritisation for the delivery of BNG measures.			

Document Updated	Change	Reason for change	Deadline submitted	Relevant Document version
Volume 6.4 ES Chapter 12 Hydrology Appendix 12F Outline Drainage Strategy [REP1-017]		Drainage Board (KLIDB) during SoCG engagement, to clarify terminology and to confirm that the KLIDB's consent will be required if any surface water discharge into ditches is	Deadline 5	Rev 3
Volume 7.3 Waste Fuel Availability Assessment [REP2-009]	for new data which became available on the date the previously updated version was submitted – most notably: • Defra Local Authority Collected Waste Statistics, 2021/22 (published May 2023).	points 2, 5, 7 and 8, including a review of tonnages in Table 4.2 and data in Table 4.7, taking into account capacity associated with cement kilns and to address and	Deadline 5	Rev 3

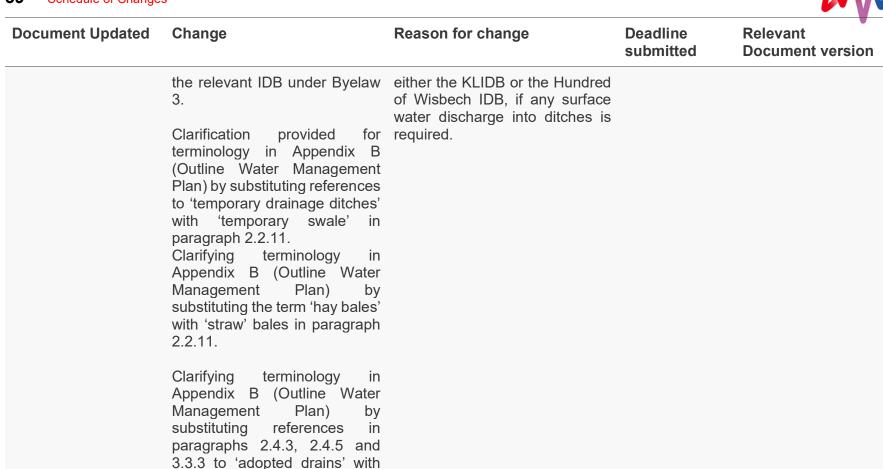


Document Updated	Change	Reason for change	Deadline submitted	Relevant Document version
	Updated document to also respond to ISH3 Action points 2, 5, 7 and 8 and to reflect other matters as follows: • The March 2023 revised draft of NPS EN-3. • Agreement of new catchment requirement with Cambridgeshire County Council. • Revised wording for the proposed waste hierarchy Requirement. • Removal of Milton Keynes from the Study Area for the local/regional assessment. • Further explanation on the definition of the Study Area for the local/regional assessment. • Amendment of the national assessment to reflect the England rather than UK position. • For the local assessment, which relies on the evidence			

36 Schedule of Change	es			W
Document Updated	Change	Reason for change	Deadline submitted	Relevant Document version
	bases of the Waste Local Plans in the Study Area, it has been made clear where data is being directly reported from extant plans; where data is being taken from untested, emerging plans and where the Applicant has provided commentary/ interpretation (Tables 4.6 and 4.7). • Further narrative around other potentially available capacity in the Study Area (both consented and unbuilt and in planning capacity). • Taking into account capacity associated with cement kilns. • Detailed consideration of the implications for fuel availability on the achievement of the Environment Improvement Plan 2023 interim (2028) and final			

37 Schedule of Change	es			<i>W</i> \N
Document Updated	Change	Reason for change	Deadline submitted	Relevant Document version
	(2042) targets for the reduction of total residual waste. • Corrections to data errors identified in the previous (Rev 2) iteration of the WFAA in Table 4.1. Changes to Appendix C (which for technical reasons, have not been shown as tracked changes on the Excel spreadsheet) are as follows: • The 'consented and operational' tab now includes a new column (G) containing the years that each of the operational facilities commenced. • Transferral of Rivenhall EfW (Essex, East of England) from the 'consented and not built' capacity to the 'consented and under construction' capacity. • Minor updates to some capacity figures to reflect the 'UK Energy from			

Document Updated	Change	Reason for change	Deadline submitted	Relevant Document version
	Waste Statistics – 2022' (May 2023), Tolvik Consulting Ltd. On the 'In planning' capacity Northacre Renewable Energy Ltd's capacity has been increased from160,000 tonnes to 243,000 tonnes to reflect a recent appeal outcome and moved from the 'in planning' tab to the 'consented and not built' tab. On the 'In planning' capacity, following Allington's (Kent) withdrawal of their application for a new line, this 350,000 tonnes of capacity has been removed.			
Volume 7.12 Outline CEMP [REP-008] Appendix B	paragraph 2.2.10 of Appendix B (Outline Water Management Plan) to confirm that any temporary dewatering discharge to a watercourse will	In response to issues raised by the King's Lynn Internal Drainage Board (KLIDB) during SoCG engagement, to clarify terminology in the Outline Water Management Plan and to confirm that consent will be required from	Deadline 5	Rev 5



'maintained

drains'

confirming in paragraphs 2.4.5 and 3.3.3 that neither the HWIDB or KLIDB maintain the

culvert beneath the A47.

and

40

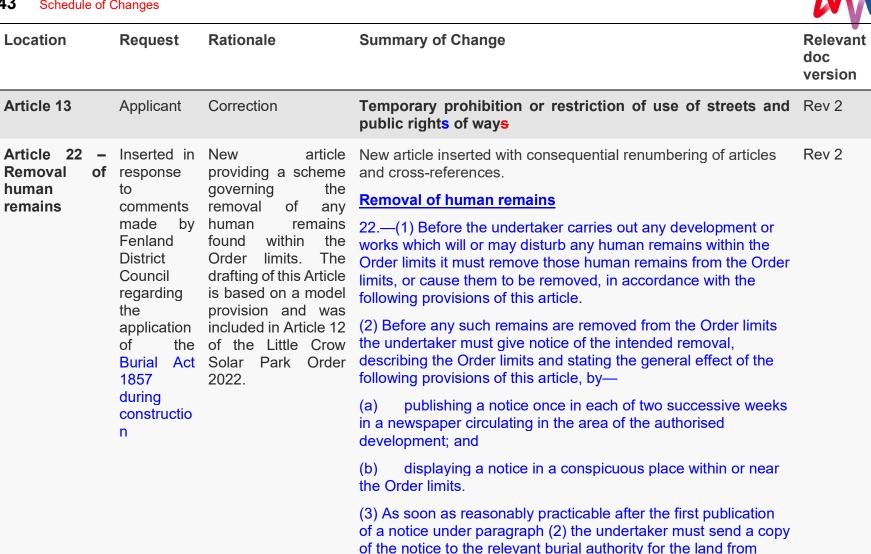
Document Updated	Change	Reason for change	Deadline submitted	Relevant Document version
	Confirming in Appendix B (Outline Water Management Plan) paragraph 3.3.3 that strike protection will be provided for the culverted drain during construction.			



Table 2.2 Schedule of Changes to Draft Development Consent Order (Volume 3.1) [APP-013] submitted at Deadline 1 and Deadline 3 [REP3-007]

Location	Request	Rationale	Summary of Change	Relevant doc version
Article 2 – Interpretation	Applicant	New definitions required as a consequence of new Requirements 22 and 23 to demonstrate the Applicant's commitment to carbon capture readiness for the authorised development	"carbon capture and export readiness reserve space" means the area identified on the carbon capture and export readiness reserve space plan for future installation and operation of any carbon capture and export equipment; "carbon capture and export readiness reserve space plan" means the document of that name identified in Table 10 of Schedule 13 and which is certified by the Secretary of State as the carbon capture and export readiness reserve space plan for the purposes of this Order;	Rev 2
Article 2 – Interpretation	Applicant	Correction	"date of final commissioning" means the date on which the commissioning of the authorised development (or any part of the authorised development as the context requires) is completed as notified as such by the undertaker to the relevant planning authority pursuant to requirement 24 20 of Schedule 2 (requirements);	Rev 2
Article 2 – Interpretation	Applicant	required as a consequence of a	"outline local air quality monitoring strategy" means the document of that name identified in Table 10 of Schedule 13 and which is certified by the Secretary of State as the outline local air quality monitoring strategy for the purposes of this Order;	Rev 2

Location	Request	Rationale	Summary of Change	Relevant doc version
		operational local air quality monitoring		
Article 2 – Interpretation	Applicant	New definition required as a consequence of amendments to Requirement 13 relating to flood risk management at Work No. 9	"outline Walsoken Substation flood emergency management plan" means the document of that name identified in Table 10 of Schedule 13 and which is certified by the Secretary of State as the outline Walsoken Substation flood emergency management plan for the purposes of this order;	Rev 2
Article 2 – Interpretation	Applicant	Correction	(3) All distances, directions, volumes, heights, widths and lengths referred to in this Order are approximate and distances between points on a numbered work comprised in the authorised development and shown on the works plans and access and public rights of way plans are taken to be measured along that work.	Rev 2
Article 11(1)	Applicant	Correction	1.—(1) The undertaker may for the purposes of the authorised development alter the layout of or construct any works in the street in the case of permanent works as specified in column (2) of Schedule 4 (streets subject to permanent alteration of layout) in the manner specified in relation to that street in column (3) of that Schedule and in the case of temporary works as specified in column (2) of Schedule 5 (streets subject to temporary alteration of layout) in the manner specified in relation to that street in column (3) of that Schedule.	Rev 2



which the relevant human remains are to be removed.

Location	Request	Rationale	Summary of Change	Relevant doc version
			(4) At any time within 56 days after the first publication of a notice under paragraph (2) any person who is a personal representative or relative of any deceased person whose remains are interred within the Order limits may give notice in writing to the undertaker of that person's intention to undertake removal of the remains.	
			(5) Where a person has given notice under paragraph (4), and the remains in question can be identified, that person may cause such remains to be—	
			(a) removed and re-interred in any burial ground or cemetery in which burials may legally take place; or	
			(b) removed to, and cremated in, any crematorium,	
			and that person must, as soon as reasonably practicable after such re-interment or cremation, provide to the undertaker a certificate for the purpose of enabling compliance with paragraph (10).	
			(6) If the undertaker is not satisfied that any person giving notice under paragraph (4) is the personal representative or relative as that person claims to be, or that the remains in question can be identified, the question must be determined on the application of either party in a summary manner by the county court, and the court may make an order specifying who must remove the remains and as to the payment of the costs of the application.	

Location	Request	Rationale	Summary of Change	Relevant doc version
			(7) The undertaker must pay the reasonable expenses of removing and re-interring or cremating the remains of any deceased person under this article.	
			(8) If—	
			(a) within the period of 56 days referred to in paragraph (4) no notice under that paragraph has been given to the undertaker in respect of any remains within the Order limits; or	
			(b) such notice is given and no application is made under paragraph (6) within 56 days after the giving of notice but the person who gave the notice fails to remove the remains within a further period of 56 days; or	
			(c) within 56 days after any order is made by the county court under paragraph (6) any person, other than the undertaker, specified in the order fails to remove the remains; or	
			(d) it is determined that the remains to which any such notice relates cannot be identified,	
			subject to paragraph (9) the undertaker must remove the remains and cause them to be re-interred in such burial ground or cemetery in which burials may legally take place as the undertaker thinks suitable for the purpose; and, so far as possible, remains from individual graves are to be re-interred in individual containers which must be identifiable by a record prepared with reference to the original position of burial of the remains that they contain.	

Location	Request	Rationale	Summary of Change	Relevant doc version
			(9) If the undertaker is satisfied that any person giving notice under paragraph (4) is the personal representative or relative as that person claims to be and that the remains in question can be identified, but that person does not remove the remains, the undertaker must comply with any reasonable request that the person may make in relation to the removal and re-interment or cremation of the remains.	
			(10) On the re-interment or cremation of any remains under this article—	
			(a) a certificate of re-interment or cremation must be sent by the undertaker to the Registrar General giving the date of re- interment or cremation and identifying the place from which the remains were removed and the place in which they were re- interred or cremated; and	
			(b) a copy of the certificate of re-interment or cremation and the record mentioned in paragraph (8) must be sent by the undertaker to the local authority mentioned in paragraph (3).	
			(11) No notice is required under paragraph (2) before the removal of any human remains where the undertaker is satisfied—	
			(a) that the remains were interred more than 100 years ago; and	
			(b) that no relative or personal representative of the deceased is likely to object to the remains being removed in accordance with this article.	

Location	Request	Rationale	Summary of Change	Relevant doc version
			(12) In this article references to a relative of the deceased are to a person who—	
			(a) is a husband, wife, civil partner, parent, grandparent, child or grandchild of the deceased; or	
			(b) is, or is a child of, a brother, sister, uncle or aunt of the deceased; or	
			(c) is the lawful executor of the estate of the deceased; or	
			(d) is the lawful administrator of the estate of the deceased.	
			(13) The removal of the remains of any deceased person under this article must be carried out in accordance with any directions which may be given by the Secretary of State.	
			(14) Any jurisdiction or function conferred on the county court by this article may be exercised by the district judge of the court.	
			(15) Section 25 of the Burial Act 1857(a) (bodies not to be removed from burial grounds, save under faculty, without licence of Secretary of State) is not to apply to a removal carried out in accordance with this article.	
			(16) The Town and Country Planning (Churches, Places of Religious Worship and Burial Ground) Regulations 1950(b) do not apply to the authorised development.	
			[Footnotes]	
			(a) 1857 c. 81. Substituted by Church of England (Miscellaneous Provisions) Measure 2014, section 2 (January 1,	

	Shariges			V
Location	Request	Rationale	Summary of Change	Relevant doc version
			2015; substitution has effect subject to transitional and saving provisions specified in S.I. 2014/2077, paragraphs 1 and 2). (b) S.I. 1950/792.	
Article 25(2)	Applicant	Correction	(2) In the case of the Order land specified in column (1) of the table in Schedule 8 (land in which only new rights etc. may be acquired) the undertaker's powers of compulsory acquisition are limited to the acquisition of existing rights and the benefit of restrictive covenants over that land and the creation and acquisition of such new rights and the imposition of such new restrictive covenants for the purpose specified in column (2) of the table in that Schedule.	Rev 2
Article 35 – Apparatus and rights of statutory undertakers in stopped up streets	Applicant	Correction	35. Where a street is altered or diverted or its use is temporarily prohibited or restricted under article 10 (street works), article 11 (power to alter layout, etc., of new streets), article 12 (construction and maintenance of new or altered means of access) or article 13 (temporary prohibition or restriction of use of streets and public right of ways) any statutory undertaker whose apparatus is under, in, on, along or across the street has the same powers and rights in respect of that apparatus, subject to Schedule 1211, as if this Order had not been made.	Rev 2
Article 40(1)(b)(i) - Defence to proceedings in respect of	Applicant	Correction	relates to premises used by the undertaker for the purposes of or in connection with the use of the authorised development and that the nuisance is attributable to the use of the authorised development which is being used in compliance with requirement 20 19 of Schedule 2 (requirements); or	Rev 2

-10 Concadic of	onangee			N.
Location	Request	Rationale	Summary of Change	Relevant doc version
statutory nuisance				
Article 44(3)	Applicant	Correction	(3) Schedule 12 is to have effect in relation to all consents, agreements or approvals required from the relevant planning authority in respect of discharge of Requirements requirements listed in Schedule 2.	Rev 2
Schedule 1 -	Applicant	Correction	Paragraph starting "In connection with"	Rev 2
Authorised Development			[] and such other buildings, structures, works or operations and modifications to, or demolition of, any existing buildings, structures or works as may be necessary or expedient for the purposes of or in connection with the construction, operation and maintenance of the works in this Schedule—1, but only within the Order limits and insofar as they are unlikely to give rise to any materially new or materially different environmental effects from those assessed in the environmental statement.	
Schedule 2 – Requirements – Paragraph 1	Applicant	Correction	1. The authorised development must not commence until after the expiry of five years of from the date on which this Order is made.	Rev 2
Schedule 2 – Requirements – Paragraph 6	Applicant	Correction	(2) The biodiversity net gain strategy must be implemented as approved under sub-paragraph (1).	Rev 2
Schedule 2 – Requirements – Paragraph 13	Norfolk County Council and King's	•	13.—(1) Prior to the date of final commissioning, a flood emergency management plan for Work Nos. 1, 1A, 1B, 2A, 2B	Rev 2

Location	Request	Rationale	Summary of Change	Relevant doc version
	Lynn and West Norfolk District Council	be submitted for approval and implemented for Work No. 9 (Walsoken Substation). The Outline Walsoken Substation flood emergency management plan has been submitted at Deadline 1	 and 9 must be submitted to the relevant planning authority for approval. (2) The flood emergency management plan for Work Nos. 1, 1A, 1B, 2A and 2B submitted for approval must be substantially in accordance with the outline flood emergency management plan. (3) The flood emergency management plan for Work No. 9 submitted for approval must be substantially in accordance with the outline Walsoken Substation flood emergency management plan. (4) The flood emergency management plans submitted and approved under sub-paragraph (1) must be implemented as approved and remain in place throughout the operation of the authorised development unless otherwise agreed by the relevant planning authority. 	
Schedule 2 – Requirements – Paragraph 14(2)	Applicant	Correction	(2) The waste hierarchy scheme will must include details of—	Rev 2
Schedule 2 – Requirements	Applicant and in response to matters raised in relevant representa tions	Applicant's commitment for the	Carbon capture and export readiness reserve space 22. Following commencement of the authorised development and until such time as the authorised development is decommissioned, the undertaker must not, without the consent of the Secretary of State—	Rev 2

Location	Request	Rationale	Summary of Change	Relevant doc version
		of these Requirements are based on Requirements 22 and 23 in Schedule 2 to the Drax Power (Generating Stations) Order 2019	 (a) dispose of any interest in the carbon capture and export readiness reserve space; or (b) do anything, or allow anything to be done or to occur which may reasonably be expected to diminish the undertaker's ability to prepare the carbon capture and export readiness reserve space for the installation and operation of carbon capture and export equipment within two years of such action or occurrence, should it be deemed feasible to do so. (2) In this paragraph "export" means the removal of carbon from the authorised development and transporting it to a place of usage or sequestration to avoid its release to the atmosphere. Carbon capture readiness monitoring report 23.—(1) The undertaker must make a report ("carbon capture and export readiness monitoring report") to the Secretary of State— 	version
			(a) on or before the date which is three months after the date of Work No. 1A full commissioning; and	
			(b) within one month of the second anniversary, and each subsequent even-numbered anniversary, of that date.	
			(2) Each carbon capture and export readiness monitoring report must provide evidence that the undertaker has complied with Requirement 22—	

Location	Request	Rationale	Summary of Change	Relevant doc version
			(a) in the case of the first carbon capture and export readiness monitoring report, since commencement of the authorised development; and	
			(b) in the case of any subsequent report, since the making of the previous carbon capture and export readiness monitoring report,	
			and explain how the undertaker expects to continue to comply with Requirement 22 over the next two years.	
			(3) Each carbon capture and export readiness monitoring report must state whether the undertaker considers the retrofit of carbon capture and export technology is feasible explaining the reasons for any such conclusion and whether any impediments could be overcome.	
			(4) Each carbon capture and export readiness monitoring report must state, with reasons, whether the undertaker has decided to seek any additional regulatory clearances, or to modify any existing regulatory clearances, in respect of any carbon capture and export readiness proposals.	
			(5) In this paragraph "export" means the removal of carbon from the authorised development and transporting it to a place of usage or sequestration to avoid its release to the atmosphere.	
	Local	New Requirement	Local air quality monitoring strategy	Rev 2
Requirements	planning authorities and in	requiring a local air quality monitoring strategy to be	27.—(1) Prior to the date of final commissioning, a local air quality monitoring strategy must be submitted to the relevant planning authority for approval. The local air quality monitoring	



Location	Request	Rationale	Summary of Cha	nge		Relevant doc version
	response to relevant representa tions	submitted for approval and implemented prior to the date of final decommissioning. The Outline Local Air Quality Monitoring Strategy has been submitted at Deadline 1	accordance with the	ne outline iality mon	val must be substantially in local air quality monitoring strategy. itoring strategy must be implemented agraph (1).	
Schedule 6 Access Table 4	 Cambridge shire County Council (CCC) 	Removal of provisions associated with the adoption of Algores Way by the local highways authority following receipt of written confirmation from CCC (as local highway authority) that it did not intend to adopt this part of	(1) Location In the County of Cambridgeshire	(2) Street Algores Way Algores Way New Bridge Lane New	Description of relevant part of a Access to the area shown coloured orange and methe area shown coloured orange and methe area shown coloured orange and methe area shown coloured orange and public rights of Access to the area shown coloured orange marked A4 on sheet 1 of the access and of way plan Access to the area shown coloured orange marked A8 on sheet 1 of the access and of way plan Access to the area shown coloured orange marked A8 on sheet 1 of the access and of way plan Access to the area shown coloured orange marked A8 on sheet 1 of the access and of way plan	
		Algores Way.	Cambridgeshire	Bridge Lane	marked A6 on sheet 1 of the access and of way plan	



Location	Request	Rationale	Summary of Cha	ange		Relevant doc version
Schedule 6 - Access - Table 5	CCC	Consequential amendments following receipt of written confirmation from CCC (as local highways authority) that it did not intend to adopt this part of Algores Way.	(1) Location In the County of Cambridgeshire In the County of Cambridgeshire In the County of Cambridgeshire	Way	Description of relevant part of Access to the area shown coloured between the area shown coloured commarked A3 and the area shown coloured and marked A5 on sheet 1 of the acceptablic rights of way plan Access to the area shown coloured marked A4 on sheet 1 of the access rights of way plan Access to the area shown coloured marked A7 on sheet 1 of the access rights of way plan	e
Schedule 8 – Land in which only new rights etc. may be acquired – Table 8 - Rows 1 to 3		Amendments required following receipt of new information from CCC (as local highways authority) as to the extent of the public highway on New Bridge Lane. Amendments also required following	1/1c, 1/1d, ref 1/1e, 1/2a, ele 2/1a, 2/1b, tel 3/1a, 3/1b, to 4/1a, 4/1b, wo 5/1a, 5/1b, an 5/1c, 6/1a, tel 6/1b, 6/1c, Rig 6/1d, 6/1e, an 6/1f, 6/1g, in	ectricity cate emetry and access characters as neced bushes we metry and phts to pass d machinery connection	all, retain, use, maintain, inspect, a construct, replace, protect and improve oles, jointing bays, protection plate other ancillary apparatus (including tembers, manholes and marker posts) as essary together with the right to fell, trichich may obstruct or interfere with the other ancillary apparatus and repass on foot, with or without by (including any temporary surface) for with the construction, use, main along of the authorised development	ıd g, ;d er ;s s, — nt

Location	Request	Rationale	Summary of	Change	Relevant doc version
		receipt of written confirmation from CCC (as local highways authority) that it did not intend to adopt part of Algores Way	6/1j, 6/1k, 6/2a, 6/2b, 7/1a, 8/1a, 8/1b, 8/2a, 9/1a, 9/1b, 9/1c, 10/1a, 10/2e,	Rights to continuous vertical and lateral support for to development Rights to install, retain, use, maintain, inspect, a refurbish, reconstruct, replace, protect and impedrains, pipes, ducts, mains, conduits, services, flue into and manage waterflows in any drains, water culverts Rights to install, execute, implement, retain, replaced to the continuous conti	
		As a result of the above, the plot numbers on the Land Plans and Book of Reference submitted at Deadline 1 have been amended and consequential	10/2f, 10/5a, 11/1a(i), 11/2a	renew, remove, relocate and plant trees, woodle hedgerows, seeding, landscaping and other ecolog together with the right to maintain, inspect and replay shrubs, hedgerows, landscaping and other ecologicand the right to pass and repass on foot, with or with plant and machinery for all purposes in connecting implementation and maintenance of landscaping a mitigation or enhancement works	
		amendments have been made to Schedule 8.		Rights to install, retain, use, maintain, inspect, a refurbish, reconstruct, replace, protect and implementing, gates, boundary treatment, public rights of other ancillary apparatus and any other works as no	
		Schedule 8 now confirms that the Applicant is only seeking a right of		Restrictions on erecting buildings or structures, allevels, planting trees or carrying out operation (including but not limited to blasting and piling obstruct, interrupt, or interfere with the exercise of	
		access and associated rights over Algores Way and not the acquisition of the	1/2a, 11/1a(i), 11/1a(ii),	damage the authorised development Rights to construct, use, maintain and improve means of access including visibility splays, care footway widening, highway alteration works and lig	



Location Req	quest	Rationale		Summary of	Change	Relevant doc version
		freehold of Algores Way	the	11/1a(iii), 11/1b(i), 11/1b(ii) 11/2a, 12/1a, 12/1b, 12/1c, 12/1d, 12/1e, 12/1f, 12/1f, 12/1h, 12/1i, 12/1j, 12/1k, 12/2a, 12/4a, 12/5a, 13/4c(ii), 13/4d, 14/1a	Rights to install, retain, use, maintain, inspect, a refurbish, reconstruct, replace, protect and imp fencing, gates, boundary treatment, public rights of other ancillary apparatus and any other works as not Rights to pass and repass on foot, with or without wand machinery for all purposes in connectic construction, use, maintenance and decommission authorised development Rights to install, retain, use, maintain, inspect, a refurbish, reconstruct, replace, protect and improve mains, wires, cables, conduits, flues, fibre optic cate conducting media of whatsoever nature Rights to install, retain, use, maintain, inspect, a refurbish, reconstruct, replace, protect and importains, pipes, ducts, mains, conduits, services, flue into and manage waterflows in any drains, wate culverts Rights to install, execute, implement, retain, reprenew, remove, relocate and plant trees, woodle hedgerows, seeding, landscaping and other ecologic together with the right to maintain, inspect and replationships, hedgerows, landscaping and other ecologic the right to pass and repass on foot, with or without wand machinery for all purposes in connecting implementation and maintenance of landscaping and mitigation or enhancement works Restrictions on erecting buildings or structures, all levels, planting trees or carrying out operations (including but not limited to blasting and piling circluding and piling and piling trees or carrying and piling and piling trees or carrying and piling	



Location	Request	Rationale	Summary o	of Change	Relevant doc version
			10/1a, 10/1b, 10/1c, 10/2a, 10/2b, 10/2c, 10/2d, 10/2e, 10/2f, 10/3a, 10/4a, 10/5a, 11/1a(i), 11/2a	obstruct, interrupt, or interfere with the exercise of damage the authorised development Rights to install, retain, use, maintain, inspect, as refurbish, reconstruct, replace, protect and improvater connection (including but not limited to pip ducting, protection plates, jointing bays, associated other ancillary apparatus) and any other works together with the right to fell, trim or lop trees and may obstruct or interfere with the said combined connection and other ancillary apparatus Rights to pass and repass on foot, with or without vand machinery (including any temporary surface) for in connection with the construction, use, main decommissioning of the authorised development Rights to continuous vertical and lateral support for the development Rights to install, retain, use, maintain, inspect, as refurbish, reconstruct, replace, protect and implementing, gates, boundary treatment, public rights of other ancillary apparatus and any other works as not the reconstruct, replace, protect and implement, retain, reprenew, remove, relocate and plant trees, woodle hedgerows, seeding, landscaping and other ecologic together with the right to maintain, inspect and replates shrubs, hedgerows, landscaping and other ecologic the right to pass and repass on foot, with or without the right to pass and repass on foot, with or without the right to pass and repass on foot, with or without the right to pass and repass on foot, with or without the right to pass and repass on foot, with or without the right to pass and repass on foot, with or without the right to pass and repass on foot, with or without the right to pass and repass on foot, with or without the right to pass and repass on foot, with or without the right to pass and repass on foot, with or without the right to pass and repass on foot, with or without the right to pass and repass on foot, with or without the right to pass and repass on foot, with or without the right to pass and repass on foot, with or without the right to pass and repass on foot, with or withou	version
				and machinery for all purposes in connecti implementation and maintenance of landscaping a mitigation or enhancement works	ıe

				W.	
Location	Request	Rationale	Summary of Change	Relevant doc version	_
			Restrictions on erecting buildings or structures, al levels, planting trees or carrying out operation (including but not limited to blasting and piling obstruct, interrupt, or interfere with the exercise of t		10
Schedule 11 – Protective Provisions – Paragraph 19(1)(b)	Cadent Gas Limited	Agreed amendments to protective provisions	Where sub-paragraphs 18(2) applies, paragraphs 23 and 24.	Rev 2	
Schedule 11 – Protective Provisions – Paragraph 20	Cadent Gas Limited	Agreed amendments to protective provisions	20.—(1) Where any street is stopped up under article 14 (stopping up of streets), if Cadent has any apparatus in the street or accessed via that street Cadent is entitled to the same rights in respect of such apparatus as it enjoyed immediately before the stopping up and the undertaker must grant to Cadent, or procure the granting to Cadent of, legal easements reasonably satisfactory to Cadent in respect of such apparatus and access to it prior to the stopping up of any such street or highway, but nothing in this paragraph affects any right of the undertaker or of Cadent to require the removal of that apparatus under paragraph 23.	Rev 2	
			(2)—Notwithstanding the temporary alteration, diversion or restriction of use of any street under the powers of article 11 (power to alter layout, etc., of streets), article 13 (temporary prohibition or restriction of use of streets and public right of ways) or article 17 (traffic regulation measures), Cadent will be at liberty at all times to take all necessary access across any such street and to execute and do all such works and things in, upon or under		

Location	Request	Rationale	Summary of Change	Relevant doc version
			any such street as it would have been entitled to do immediately before such temporary alteration, diversion or restriction in respect of any apparatus which at the time of the stopping up or diversion was in that street.	
Schedule 11 – Protective Provisions – Paragraph 22(2)	Cadent Gas Limited	Agreed amendments to protective provisions	As a condition of agreement between the parties in sub-paragraph (1), prior to the construction or maintenance of any part of the authorised development (or in such other timeframe as may be agreed between Cadent and the undertaker) that is subject to the requirements of this Part of this Schedule that will cause any conflict with or breach the terms of any easement or other legal or land interest of Cadent or affect the provisions of any enactment or agreement regulating the relations between Cadent and the undertaker in respect of any apparatus laid or erected in land belonging to or secured by the undertaker, the undertaker must as Cadent reasonably requires enter into such deeds of consent upon such terms and conditions as may be agreed between Cadent and the undertaker acting reasonably and which must be no less favourable on the whole to Cadent unless otherwise agreed by Cadent, and the undertaker must use reasonable endeavours to procure or secure the consent to and entering into of such deeds and variations by all other third parties with an interest in the land at that time who are affected by such authorised development or maintenance thereof.	Rev 2
Schedule 11 – Protective Provisions – Paragraph 22(5) and (6)	Cadent Gas Limited	Agreed amendments to protective provisions	(5) As a condition of an agreement under sub-paragraph (1) that involves de-commissioned apparatus being left in situ the undertaker must accept a surrender of any existing easement or other interest of Cadent in such decommissioned apparatus and	Rev 2

	· ·			
Location	Request	Rationale	Summary of Change	Relevant doc version
			release Cadent from all liabilities in respect of such de- commissioned apparatus from the date of such surrender.	
			(6) Where an undertaker acquires land which is subject to any Cadent right or interest (including, without limitation, easements and agreements relating to rights or other interests) and the provisions of paragraph 7 do not apply, the undertaker must, unless Cadent agrees otherwise—	
			(a) retain any notice of Cadent's easement, right or other interest on the title to the relevant land when registering the undertaker's title to such acquired land; and	
			(b) where no such notice of Cadent's easement, right or other interest exists in relation to such acquired land or any such notice is registered only on the Land Charges Register, include with its application to register title to the undertaker's interest in such acquired land at the Land Registry a notice of Cadent's easement, right or other interest in relation to such acquired land.	
Schedule 11 – Protective Provisions – Paragraph 25(8)	Gas	Agreed amendments to protective provisions	(8) If Cadent, in consequence of the works proposed by the undertaker, reasonably requires the removal of any apparatus and gives written notice to the undertaker of that requirement, paragraphs (1) to (3) and (6) to (8) apply as if the removal of the apparatus had been required by the undertaker under paragraph 23(2) provided that such written notice must be given by Cadent to the undertaker within 28 42 days of submission of a plan pursuant to sub–paragraph (1).	Rev 2

Schedule of the	Changes			
Location	Request	Rationale	Summary of Change	Relevant doc version
Schedule 11 – Protective Provisions – Paragraph 26(1)	Cadent Gas Limited	Agreed amendments to protective provisions	Subject to the following provisions of this paragraph, the undertaker must pay to Cadent on demand, all charges, costs and expenses reasonably anticipated or reasonably incurred by Cadent in, or in connection with, the inspection, removal, relaying or replacing, alteration or protection of any apparatus or the construction of any new or alternative apparatus which may be required in consequence of the execution of any authorised development including without limitation—	Rev 2
Schedule 11 – Protective Provisions – Paragraph 26(6)	Cadent Gas Limited	Agreed amendments to protective provisions	(6) Where the undertaker has paid to Cadent monies in respect of any reasonably anticipated charges, costs and expenses in accordance with sub-paragraph (1) and such charges, costs and expenses are subsequently not incurred by Cadent, Cadent must repay to the undertaker on demand the amount of such charges, costs and expenses.	Rev 2
Schedule 11 – Protective Provisions – Paragraph 27(1)(b)	Cadent Gas Limited	Agreed amendments to protective provisions	(b) indemnify Cadent for any other expenses, loss, demands, proceedings, damages, claims, penalty, compensation or costs properly incurred by, paid by or recovered from Cadent, by reason or in consequence of any such damage or interruption or Cadent becoming liable to any third party as aforesaid other than arising from any negligence, omission or default of Cadent.	Rev 2
Schedule 11 – Protective Provisions – Paragraph 27(3)(b)	Cadent Gas Limited	Agreed amendments to protective provisions	(b) any part of the authorised development or any other works authorised by this Part of this Schedule carried out by Cadent as an assignee, transferee or lessee of the undertaker with the benefit of the Order pursuant to section 156 (benefit of order granting development consent) of the 2008 Act or in the exercise of any functions conferred by this Order pursuant to a grant or transfer under article 8 (consent to transfer benefit of the Order)	Rev 2

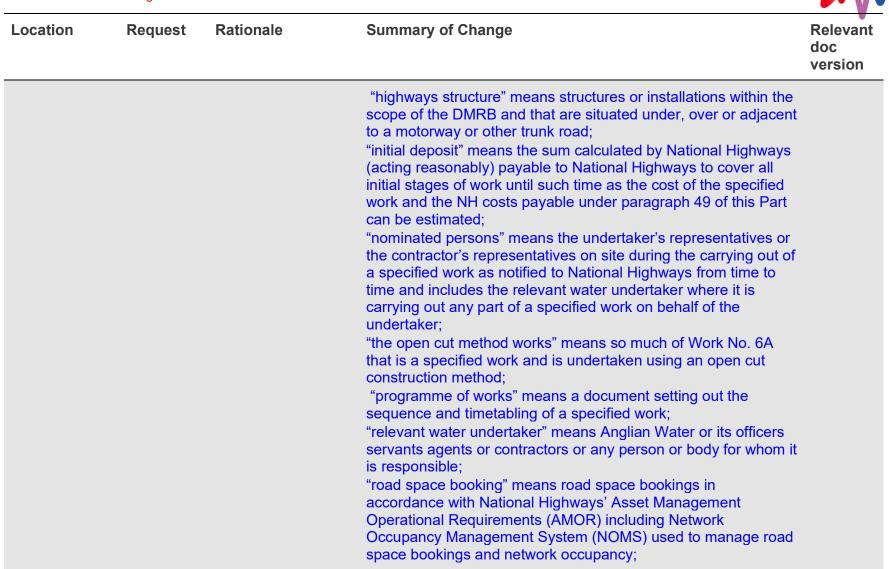
Request	Rationale	Summary of Change	Relevant doc version
		subject to the proviso that once such works become apparatus, any specified works yet to be executed and not falling within this paragraph (b) are subject to the full terms of this Part of this Schedule including this paragraph 27 in respect of such new apparatus.	
Cadent Gas Limited	Agreed amendments to protective provisions	32. Notwithstanding article 43 (service of notices) any plans submitted to Cadent by the undertaker pursuant to subparagraph 25(1) must be sent via email to Cadent Gas Limited Plant Protection at plantprotection@cadentgas.com copied by email to vicky.cashman@cadentgas.com toby.feirn@cadentgas.com and sent to the General Counsel Department at Cadent's registered office or such other address as Cadent may from time to time appoint instead for that purpose and notify to the undertaker in writing.	Rev 2
National Highways	Updated protective provisions following discussions with National Highways (note that the protective provisions are still under negotiation)	Application 44.—(1) The following provisions of this Part of this Schedule, apply for the protection of National Highways and have effect unless otherwise agreed in writing between the undertaker and National Highways, have effect. (2) Nothing in this Order affects or prejudices the operation of the powers and duties of National Highways or the Secretary of State under the Highways Act 1980, the Road Traffic Regulation Act 1984, the New Roads and Street Works Act 1991, the Transport Act 2000(a), or the Town and Country Planning (General Permitted Development) (England) Order 2015(b). [Footnotes]	Rev 2
	Cadent Gas Limited	Cadent Agreed Gas amendments to Limited protective provisions National Highways provisions following discussions with National Highways (note that the protective provisions are still under	Subject to the provise that once such works become apparatus, any specified works yet to be executed and not falling within this paragraph (b) are subject to the full terms of this Part of this Schedule including this paragraph 27 in respect of such new apparatus. Cadent Gas amendments to protective provisions are still under negotiation) National Highways (note that the protective provisions are still under negotiation) Subject to the provise that once such works become apparatus, any specified works yet to be executed and not falling within this paragraph (b) are subject to the full terms of this Part of this Schedule, any submitted to Cadent by the undertaker pursuant to subparagraph 25(1) must be sent via email to Cadent Gas Limited Plant Protection at plantprotection@cadentgas.com copied by enail to vicky.cashman@cadentgas.com toby.feirn@cadentgas.com and sent to the General Counsel Department at Cadent's registered office or such other address as Cadent may from time to time appoint instead for that purpose and notify to the undertaker in writing. Application 44.—(1) The following provisions of this Part of this Schedule, apply for the protection of National Highways and have effect unless otherwise agreed in writing between the undertaker and National Highways, have effect. (2) Nothing in this Order affects or prejudices the operation of State under the Highways Act 1980, the Road Traffic Regulation Act 1984, the New Roads and Street Works Act 1991, the Transport Act 2000(a), or the Town and Country Planning (General Permitted Development) (England) Order 2015(b).

Location	Request	Rationale	Summary of Change	Relevant doc version
			(b) S.I. 2015/596.	
			Interpretation (1) In the second seco	
			45. —(1) Where the terms defined in article 2 (interpretation) of this Order are inconsistent with subparagraph (2) the latter	
			prevail.	
			(2) In this Part of this Schedule—	
			"highway" means any highway of which National Highways is the highway authority;	
			"National Highways" means National Highways Limited	
			(company number 13574541);	
			"plans" includes sections, designs, drawings, specifications, soil	
			reports, staging proposals, programmes, calculations, methods of construction, risk assessments and details of the extent,	
			timing and duration of any proposed occupation of any highway	
			and "approved plans" means plans approved or deemed to be	
			approved or settled by arbitration in accordance with the	
			provisions of this Part of this Schedule; and	
			"property of National Highways" means any apparatus or street	
			furniture of the relevant highway authority affixed to or placed	
			under any highway.	
			"administration fee" means the fee payable pursuant to the	
			provisions of this Part of this Schedule that represent the internal	
			costs of National Highways in administering the implementation	
			of the specified work and charged as a flat fee based on the	
			value of the specified works only;	
			"as built information" means one digital copy of the following information —	
			(a) as constructed drawings in both PDF and Auto CAD DWG formats for anything designed by the undertaker, in	

Location	Request	Rationale	Summary of Change	Relevant doc version
			compliance with GG184 (Specification for the use of Computer Aided Design) or any successor document; (b) list of suppliers and materials used and test results and (where in the opinion of National Highways, following due diligence and assessment while acting reasonably, the carrying out of a specified work may have a materially adverse effect on any part of the highways drainage system maintained by National Highways) CCTV surveys; (c) product data sheets and technical specifications for all materials used; (d) as constructed information for any utilities discovered or moved during the works; (e) method statements for the works carried out; (f) in relation to road lighting, signs, and traffic signals any information required by Series 1300 and 1400 of the Specification for Highway Works or any replacement or modification of it; (g) organisation and methods manuals for all products used; (h) as constructed programme; (i) test results and records as required by the detailed design information and during construction phase of the specified work; (j) the health and safety file to include the geotechnical feedback report required under CD622; and (k) other such information as is required by National Highways to be used to update all relevant databases and to ensure compliance with National Highway's Asset Data Management Manual as is in operation at the relevant time,	

Schedule of Changes					
Location	Request	Rationale	Summary of Change	Relevant doc version	
			provided that the items referred to in sub-paragraph (c) and (g) will only be required to be submitted if the relevant specified work would require any of the works of a description referred to in article 10 (street works) or article 17 (traffic regulation measures) of this Order to be carried out in relation to any highway for which National Highways is the highways authority. "the bond sum" means the sum equal to 200% of the cost of the carrying out of the specified works (to include all costs plus any commuted sum) or such other sum agreed between the undertaker and National Highways; "the cash surety" means the sum agreed between the undertaker and National Highways and being equal to the cost of the carrying out of the open cut method works; "commuted sum" means such sum calculated as provided for in paragraph 56 of this Part of this Schedule to be used to fund the future cost of maintaining the restored highway following completion of the open cut method works; "condition survey" means a survey of the condition of National Highways structures and assets (including, but not limited to pavements, lighting, soft estates, signals, barriers, drainage and cabling) within the Order limits that in the reasonable opinion of National Highways may be affected by a specified work, and further to include, where the undertaker, following due diligence and assessment, identifies a specified part of the highways drainage system maintained by National Highways that National Highways reasonably considers may be materially and adversely affected by a specified drains;		

Location	Request	Rationale	Summary of Change	Relevant doc version
			"contractor" means any contractor or sub-contractor appointed by the undertaker to carry out a specified work; "detailed design information" means drawings specifications and calculations as appropriate for the following— (a) regime of California Bearing Ratio testing; (b) earthworks including supporting geotechnical assessments required by CD622 (Managing geotechnical risk) of the DMRB or any successor document and any required strengthened earthworks appraisal form certification; (c) proposed departures from DMRB standards; (d) utilities diversions; (e) topographical survey; (f) health and safety information including any asbestos survey required by GG105 (asbestos management) or any successor document; and (g) other such information that may be reasonably required by National Highways to inform the detailed design of a specified work. "DMRB" means the Design Manual for Roads and Bridges or any replacement, revision or modification of it; "the framework contract" means the contract between National Highways and the highway operations and maintenance contractor for the maintenance and operation of parts of the trunk road which are within the Order limits or any successor or replacement contract that may be current at the relevant time; "the highway operations and maintenance contractor" means the contractor appointed by National Highways under the framework contract;	



Location	Request	Rationale	Summary of Change	Relevant doc version
			"specified work" means so much of any work authorised by this Order, including any maintenance of that work, as is in or under the trunk road; and "trunk road" for the purpose of these protective provisions means any highway for which National Highways is the highway authority. General 46.—(1) Notwithstanding the limits of deviation permitted pursuant to article 3(2) of this Order, no works in carrying out, maintaining or diverting the authorised development may be carried out under the trunk road at a distance within 4 metres of the lowest point of the ground. (2) Notwithstanding the powers granted to the undertaker pursuant to this Order, if the carrying out of any specified work would require any works to be carried out in relation to the trunk road, excluding the works authorised in relation to the A47 specified in Schedule 3 (streets subject to street works), Schedule 5 (streets subject to temporary alteration of layout) and Schedule 7 (temporary prohibition or restriction of the use of streets or public right of ways) the undertaker must enter into an agreement with National Highways prior to the commencement of any such work. Prior approvals 47.—(1) No specified work may commence until— (a) the programme of works has been approved by National Highways; (b) the following details relating to the specified work have been submitted to and approved by National Highways— (i) the detailed design information;	

Location	Request	Rationale	Summary of Change	Relevant doc version
			 (ii) details of any proposed road space bookings with National Highways; (iii) (if details have been supplied pursuant to sub-paragraph (ii)) a scheme of traffic management; and (iv) the identity of any contractor and nominated persons; (c) if the carrying out of a specified work requires the booking of any road space with National Highways and a scheme of traffic management and a process for stakeholder liaison has been submitted by the undertaker and approved by National Highways, such scheme to be capable of amendment by agreement between the undertaker and National Highways from time to time; (d) any stakeholder liaison that may be required has taken place in accordance with the process for such liaison agreed between the undertaker and National Highways under subparagraph (c); (e) any further information that National Highways may reasonably request within 14 days of the submission of the detailed design of the submission of the detailed design of a specified work has been supplied to National Highways; and (f) a condition survey and a reasonable regime of monitoring the structures, assets and pavements that are the subject of the condition survey has been submitted to and approved by National Highways; and (g) in respect of so much of Work No. 6A that is a specified work, a ground condition survey has been submitted to and approved by National Highways must provide the undertaker with a list, which is to be agreed between the parties acting reasonably, of 	

Location

Request

Rationale

MN	
Relevant doc version	

all the structures, assets and pavements to be subject to both a condition survey and reasonable regime of monitoring pursuant to sub-paragraph (1)(f) and paragraph 50 of this Part of this Schedule before the first condition survey is conducted and the reasonable regime of monitoring is implemented.

Summary of Change

- (3) National Highways must prior to the commencement of a specified work inform the undertaker of the identity of the person who will act as a point of contact on behalf of National Highways to consider the information required under sub-paragraph 47 and of the identity of the person or persons who are authorised to give consent or approval on behalf of National Highways for any matter requiring approval or consent in these provisions.
- (4) Any approval of National Highways required by this paragraph—
- (a) must not be unreasonably withheld or delayed;
- (b) in the case of a refusal must be accompanied by a statement of grounds for refusal;
- (c) is deemed to have been refused if it is neither given or refused within 56 days of the submission of the relevant information (if further information is requested by National Highways any such request must be submitted to the undertaker within 28 days of submission of the relevant information under this sub-paragraph (c) and the provision of such further information by the undertaker will not be deemed to constitute a new application for approval pursuant to this paragraph); and (d) Wherever in this Part of this Schedule provision is made with respect to the approval or consent of National Highways
- (d) Wherever in this Part of this Schedule provision is made with respect to the approval or consent of National Highways, that approval or consent must be in writing and subject to such reasonable terms and may be given subject to any reasonable



Location	Request	Rationale	Summary of Change	Relevant doc version
			conditions as National Highways may require considers necessary. (5) Except where an approval has been provided under subparagraph 47, the undertaker must not exercise— (a) article 4 (maintenance of the authorised development); (b) article 10 (street works); (c) article 11 (power to alter layout, etc., of streets); (d) article 12 (construction and maintenance of new or altered means of access); (e) article 13 (temporary prohibition or restriction of use of streets and public right of ways); (f) article 15 (access to works); (g) article 18 (discharge of water); (h) article 19 (authority to survey and investigate the land); (i) article 20 (protective work to buildings); (j) article 21 (felling or lopping of trees); (k) article 23 (compulsory acquisition of land); (l) article 25 (compulsory acquisition of rights and imposition of restrictive covenants); (m) article 26 (acquisition of subsoil only); (n) article 28 (power to override easements and other rights); (o) article 32 (temporary use of land for carrying out the authorised development); (p) article 33 (temporary use of land for maintaining the authorised development) of this Order over any part of the trunk road without the consent of National Highways, and National Highways may in connection with any such exercise require the undertaker to provide details	

72 Schedule	Z Schedule of Changes			V
Location	Request	Rationale	Summary of Change	Relevant doc version
			of any proposed road space bookings and/or submit a scheme of traffic management for National Highways' approval. Construction of the specified work	
			48.—(1) The undertaker must, prior to commencement of a specified work, give to National Highways 28 days' notice in writing of the date on which the specified work will start unless otherwise agreed by National Highways. (2) If the carrying out of any part of the authorised development requires the booking of road space with National Highways, the undertaker must comply with National Highway's road space booking procedures prior to and during the carrying out of the specified work and no specified work for which a road space booking with National Highways is required will commence without a road space booking having first been secured from National Highways. (3) Any specified work must be carried out to the reasonable satisfaction of National Highways (acting reasonably) in	
			accordance with— (a) the relevant detailed design information and programme of works approved pursuant to paragraph 47 above or as subsequently varied by agreement between the undertaker and National Highways; (b) where relevant, the DMRB, the Specification for Highway Works (contained within the Manual of Contract Documents for Highways Works) together with all other relevant standards as required by National Highways to include, inter alia, all relevant interim advice notes and any amendment to or replacement thereof for the time being in force save to the extent that any	

73	73 Schedule of Changes			M	
Lo	cation	Request	Rationale	Summary of Change	Relevant doc version
				departures or exceptions from those standards apply which have been approved by National Highways; and (c) any reasonable conditions of National Highways notified by National Highways to the undertaker pursuant to paragraph 47(4)(d) of this Part of this Schedule. (4) The undertaker must ensure that, where possible, the highway is kept free from mud, soil and litter as a result of the carrying out of a specified work; (5) The undertaker must permit and must require the contractor to permit at all reasonable times persons authorised by National Highways (whose identity must have been previously notified to the undertaker by National Highways) to gain access to a specified work for the purposes of inspection and supervision of a specified work or method of construction of such work. (6) If any specified work is constructed— (a) other than in accordance with the requirements of this Part of this Schedule; or (b) in a way that causes damage to the highway, any highway structure or asset or any other land of National Highways, National Highways may by notice in writing require the undertaker, at the undertaker's own expense, to comply with the requirements of this Part of this Schedule or put right any damage notified to the undertaker under this Part of this Schedule. (7) If within 56 days of the date on which a notice under subparagraph (6) is served on the undertaker, the undertaker has failed to take steps to comply with the notice, National Highways may carry out the steps required of the undertaker and may	

Location	Request	Rationale	Summary of Change	Relevant doc version
			recover from the undertaker any expenditure reasonably incurred by National Highways in so doing, such sum to be payable within 30 days of demand. Where the steps required to be taken pursuant to any notice require the submission of any information for the prior approval of National Highways under paragraph 47 of this Part of this Schedule, the submission of that information will evidence that the undertaker has taken steps to comply with a notice served by National Highways under sub-paragraph (6). (8) National Highways may, at its discretion, in its notice in writing to the undertaker given pursuant to sub-paragraph (6) state that National Highways intend to put right the damage notified to the undertaker, and if it intends to do so it shall give the undertaker not less than 28 days' notice of its intention to do so and National Highways may recover from the undertaker any reasonable expenditure incurred by National Highways in doing so. (9) Nothing in this Part of this Schedule prevents National Highways from, in the event of an emergency or to prevent the occurrence of danger to the public, carrying out any work or taking any such action as it reasonably believes to be necessary as a result or in connection with of the carrying out of the specified works without prior notice to the undertaker and National Highways may recover from the undertaker any reasonable expenditure incurred by National Highways in so doing. Payments 49.—(1) The undertaker must pay to National Highways a sum equal to the whole of any costs and expenses which National	

MXZ

Location	Request	Rationale	Summary of Change	Relevant doc version
			Highways reasonably incurs (including costs and expenses for using internal or external staff) in relation to any specified work and in relation to any approvals sought under this order including— (a) the checking and approval of the information required under paragraph 47; (b) the supervision of a specified work; (c) contractual costs properly payable to the highway operations and maintenance contractor as a consequence of any specified work, including costs incurred by the highway operations and maintenance contractor in carrying out the tasks referred to in sub-paragraphs (a) and (b), in which case National Highways will be responsible for the payment of any sums received from the undertaker under this paragraph to the highway operations and maintenance contractor; (d) the administration fee and legal costs, reasonably and properly incurred; and (e) any value added tax which is payable by National Highways only in respect of such costs arising under this subparagraph 49 and for which it cannot obtain reinstatement from HM Revenue and Customs, sub-paragraphs (a) to (e) together comprising "the NH costs". (2) The undertaker must pay to National Highways upon demand and prior to such costs being incurred the total costs that National Highways believe will be properly and necessarily incurred by National Highways in undertaking any statutory procedure or preparing and bringing into force any traffic regulation order or orders necessary to carry out or for effectively implementing the authorised development.	

Location	Request	Rationale	Summary of Change	Relevant doc version
			(3) National Highways must notify the undertaker of the amount required for the Initial Deposit as soon as reasonably practicable and the undertaker must pay an amount equal to that sum within 28 days of receipt of the notification. (4) National Highways must provide the undertaker with a fully itemised invoice showing its estimate of the NH costs including its estimate of the administration fee prior to the commencement of a specified work and the undertaker must pay to National Highways the estimate of the NH costs prior to commencing the specified work and in any event prior to National Highways incurring any cost. (5) If at any time after the payment referred to in sub-paragraph (3) or (4) has become payable, National Highways reasonably believes that the NH costs will exceed the relevant sum notified to the undertaker it may give notice to the undertaker of the amount that it believes the NH costs will exceed the relevant sum (excess) and the undertaker must pay to National Highways within 28 days of the date of the notice a sum equal to the excess. (6) National Highways must give the undertaker a final account of the NH costs referred to in sub paragraph 49, as a fully itemised invoice, within 30 days of the undertaker notifying to National Highways that a specified work has been completed. (7) Within 30 days of the issue of the final account— (a) if the final account shows a further sum as due to National Highways the undertaker must pay to National	
			Highways the sum shown due to it; or (b) if the account shows that the payment or payments previously made by the undertaker have exceeded the costs	

Location	Request	Rationale	Summary of Change	Relevant doc version
			incurred by National Highways, National Highways must refund the difference to the undertaker. (8) If any payment due under any of the provisions of this Part of this Schedule is not made on or before the date on which it falls due the party from whom it was due must at the same time as making the payment pay to the other party interest at 1% above the rate payable in respect of compensation under Section 32 of the 1961 Act for the period starting on the date upon which the payment fell due and ending with the date of payment of the sum on which interest is payable together with that interest. Completion of a specified work 50.—(1) Within 56 days of the completion of a specified work, the undertaker must arrange for the ground conditions, highway structures, assets and pavements that were the subject of the condition survey carried out in respect of the specified work to be re-surveyed and must submit the re-survey to National Highways for its approval. (2) If the re-survey carried out pursuant to sub-paragraph 50 indicates that any damage has been caused to any highways structure or pavement, the undertaker must submit a scheme for remedial works in writing to National Highways for its approval in writing, which must not be unreasonably withheld or delayed, and must carry out the remedial works at its own cost and in accordance with the scheme submitted. (3) If the undertaker fails to carry out the remedial work in accordance with the approved scheme, National Highways may carry out the steps required of the undertaker and may recover from the undertaker any expenditure reasonably incurred by	

Location	Request	Rationale	Summary of Change	Relevant doc version
			National Highways in so doing, such sum to be payable within 30 days of demand. (4) National Highways may, at its discretion, at the same time as giving its approval to the condition survey, give notice in writing to the undertaker stating that National Highways will remedy the damage identified by the condition survey and National Highways may recover from the undertaker any reasonable expenditure incurred by National Highways in so doing. (5) Within 10 weeks of the completion of a specified work, the undertaker must submit to National Highways the as built information for that specified work, both in hard copy and electronic form. (6) The undertaker must make available to National Highways upon reasonable request copies of any survey or inspection reports produced pursuant to any inspection or survey of any specified work following its completion that the undertaker may from time to time carry out. Re-survey of ground conditions after 12 months 51.—(1) Within 56 days of the date 12 months after the date of completion of a specified work that forms part of Work No. 6A the undertaker must arrange for the ground conditions to be resurveyed and must submit the re-survey to National Highways for its approval. (2) If the re-survey carried out pursuant to sub-paragraph 51 indicates that any damage has been caused to any highways structure or pavement as a result of the specified work the undertaker must submit a scheme for remedial works in writing to National Highways for its approval in writing, which must not be unreasonably withheld or delayed, and must carry out the	

Location	Request	Rationale	Summary of Change	Relevant doc version
			remedial works at its own cost and in accordance with the scheme submitted. (3) If the undertaker fails to carry out the remedial work in accordance with the approved scheme, National Highways may carry out the steps required of the undertaker and may recover from the undertaker any expenditure reasonably incurred by National Highways in doing so, such sum to be payable within 30 days of demand. (4) National Highways may, at its discretion, at the same time as giving its approval to the condition survey, give notice in writing to the undertaker stating that National Highways will remedy the damage identified by the condition survey and National Highways may recover from the undertaker any reasonable expenditure incurred by National Highways in doing so. (5) The undertaker must make available to National Highways upon reasonable request copies of any survey or inspection reports produced pursuant to any inspection or survey of any specified work following its completion that the undertaker may from time to time carry out. Security for the open cut method works 52.—(1) The undertaker must not commence any open cut method works until— (a) the undertaker procures that the open cut method works are secured by a bond from a bondsman first approved by National Highways, such approval not to be unreasonably withheld or delayed, to indemnify National Highways against all losses, damages, costs or expenses arising from any breach of any one or more obligations of the undertaker in respect of the exercise of the powers under this Order in respect of the open	

Location	Request	Rationale	Summary of Change	Relevant doc version
			cut method works under the provisions of this Part of this Schedule provided that the maximum liability of the bond must not exceed the bond sum; and (b) the undertaker has provided the cash surety which may be utilised by National Highways in the event of the undertaker failing to meet its obligations to make payments under paragraph 49 relating to the open cut method works or to carry out works the need for which arises from a breach of one or more of the obligations of the undertaker under the provisions of this Part of this Schedule relating to the open cut method works. (2) Sub-paragraph 52 does not apply where the open cut method works are carried out by the relevant water undertaker pursuant to the 1991 Act. Commuted sums 53.—(1) National Highways must provide to the undertaker an estimate of the commuted sum, calculated in accordance with FS Guidance S278 Commuted Lump Sum Calculation Method dated 18 January 2010 or any successor guidance, prior to the commencement of the open cut method works. (2) The undertaker must pay to National Highways the commuted sum within 56 days of the completion of the open cut method works. (3) Sub-paragraphs 53 and (2) do not apply where the open cut method works are carried out by the relevant water undertaker pursuant to the 1991 Act. Indemnification 54.—(1) Subject to sub-paragraphs (2) and (3), the undertaker must indemnify National Highways from and against all costs, expenses, damages, losses and liabilities suffered by National	

	MX
	Relevant doc version
and,	
nts	
ake e ph	
er	
ions. nay	
) in	

Location	Request	Rationale	Summary of Change	Relevant doc version
			Highways arising from or in connection with any claim, demand, action or proceedings resulting from damage caused by the construction, maintenance or use of the specified works. (2) Sub-paragraph 54 does not apply if the costs expenses liabilities and damages were caused by or arose out of the neglect or default of National Highways or its officers servants agents or contractors or any person or body for whom it is responsible. (3) If any person makes a claim or notifies an intention to make a claim against National Highways which may reasonably be considered likely to give rise to a liability under this paragraph then National Highways must— (a) as soon as reasonably practicable give the undertaker reasonable notice of any such third party claim or demand, specifying the nature of the indemnity liability in reasonable detail; and (b) not make any admission of liability, agreement or compromise in relation to the indemnity liability without first consulting the undertaker and considering their representations. (4) The undertaker acknowledges that National Highways may receive statutory compensation claims and that National Highways may not be able to comply with sub-paragraph (3) in respect of such claims. (5) Where National Highways considers that sub-paragraph (4) applies to any claim or demand it must give notice of that view as part of the relevant notice provided pursuant to sub-paragraph (3)(a). In exercising the powers conferred by this Order in relation to any highway the undertaker must have regard to the potential	

Location	Request	Rationale	Summary of Change	Relevant doc version
			disruption of traffic which may be caused and must seek to minimise such disruption so far as is reasonably practicable. — Before commencing the construction of, or the carrying out of any work which involves interference with a highway, the undertaker must submit to National Highways for its approval plans relating thereto, and the works must not be carried out except in accordance with the plans submitted to, and approved by, National Highways. If within 28 days after the plans have been submitted National Highways has not approved or disapproved them, it is deemed to have approved the plans as submitted. Any officer of National Highways duly appointed for the purpose may at all reasonable times, on giving to the undertaker such notice as may in the circumstances be reasonable, enter upon and inspect any part of the works authorised by this Order which—	
			is in, over or under any highway; or which may affect any highway or any property of National Highways, during the carrying out of the work, and the undertaker must give to such officer all reasonable facilities for such inspection and, if the officer is of the opinion that the construction of the work is attended with danger to any highway or to any property of National Highways on or under any highway, the undertaker must adopt such measures and precautions as may be reasonably practicable for the purpose of preventing any damage or injury to the highway. In the construction of any part of the said works under a highway no part of it shall, except with the consent of National	



Highways, be so constructed as to interfere with the provision of proper means of drainage of the surface of the highway. — 46. The undertaker must not alter, disturb or in any way interfere with any property of National Highways on or under any highway, or the access thereto, without the consent of the National Highways, and any alteration, diversion, replacement or reconstruction of any such property which may be necessary may be made by National Highways or the undertaker as the National Highways thinks fit, and the expense reasonably incurred by National Highways in so doing must be repaid to National Highways by the undertaker. —The undertaker must not under the powers conferred by or	Location	Request	Rationale	Summary of Change	Relevant doc version
under this Order without the consent of National Highways, acquire or enter upon, take or use whether temporarily or permanently or acquire any new rights over any part of any highway, including subsoil beneath the surface of any highway. If within 28 days after a request for consent has been submitted National Highways has not given or refused such consent, it is deemed to have consented to the request as submitted. — Where any part of any highway has been broken up or disturbed by the undertaker, the undertaker must make good the subsoil, foundations and surface of that part of the highway to the reasonable satisfaction of National Highways and must maintain the same to the reasonable satisfaction of National Highways for such time as may reasonably be required for the permanent reinstatement of the highway. The reinstatement of the highway must be carried out by the undertaker to the reasonable satisfaction of National Highways in accordance with such requirements as to				proper means of drainage of the surface of the highway. —46. The undertaker must not alter, disturb or in any way interfere with any property of National Highways on or under any highway, or the access thereto, without the consent of the National Highways, and any alteration, diversion, replacement or reconstruction of any such property which may be necessary may be made by National Highways or the undertaker as the National Highways thinks fit, and the expense reasonably incurred by National Highways in so doing must be repaid to National Highways by the undertaker. The undertaker must not under the powers conferred by or under this Order without the consent of National Highways, acquire or enter upon, take or use whether temporarily or permanently or acquire any new rights over any part of any highway, including subsoil beneath the surface of any highway. If within 28 days after a request for consent has been submitted National Highways has not given or refused such consent, it is deemed to have consented to the request as submitted. — Where any part of any highway has been broken up or disturbed by the undertaker, the undertaker must make good the subsoil, foundations and surface of that part of the highway to the reasonable satisfaction of National Highways for such time as may reasonably be required for the permanent reinstatement of the highway. The reinstatement of that part of the highway must be carried out by the undertaker to the reasonable satisfaction of National	

M
Relevant doc
version

04 Schedule	4 Schedule of Changes			VVV
Location	Request	Rationale	Summary of Change	Relevant doc version
			specification of material and standards of workmanship as may be prescribed for equivalent reinstatement work by regulations made under section 71 of the 1991 Act.	

If any damage to any highway or any property of National Highways on or under any highway is caused by, or results from, the construction of any work authorised by this Order or any act or omission of the undertaker, its contractors, agents or employees whilst engaged upon such work, the undertaker must, in the case of damage to a highway, make good such damage to the reasonable satisfaction of National Highways and, where the undertaker does not make good, or in the case of damage to property of National Highways, the undertaker must pay reasonable compensation to National Highways for such damage.

The fact that any act or thing may have been done in accordance with plans approved by National Highways does not (if it was not attributable to the act, neglect or default of National Highways or of any person in its employment or its contractors or agents) exonerate the undertaker from any liability, or affect any claim for damages, under this Part or otherwise.

(6) National Highways must use its reasonable endeavours to mitigate in whole or in part and to minimise any costs, expenses, loss, demands, and penalties to which the indemnity under this paragraph 48 applies. If where it is within National Highway's reasonable gift and control to do so and which expressly excludes any obligation to mitigate liability arising from third parties which is outside of National Highway's control. If reasonably requested to do so by the undertaker, National Highways must provide an explanation of how the any claim has

Location	Request	Rationale	Summary of Change	Relevant doc version
			been mitigated or minimised or where mitigation or minimisation is not possible an explanation as to why. (7) The undertaker is only liable under paragraph 48 for claims reasonably incurred by agrees to pay National Highways any sum due under this paragraph within 28 days of written demand. Arbitration 55.Any difference or dispute arising between the undertaker and the relevant highway authority National Highways under this part Part of this schedule Schedule (other than in difference as to the meaning or construction of this Part of this Schedule) shall be resolved must, unless otherwise agreed in writing between the undertaker and National Highways, be determined by arbitration under in accordance with article 46 (arbitration).	
Schedule 11 – Paragraph 58	Internal Drainage Board	Amendments to protective provisions made in response to comments from the King's Lynn Drainage Board (note that the protective provisions are still under negotiation)	Insert: (2) In respect of any specified work that includes the crossing of any existing culvert by Work No. 7 or 8, any plans submitted for approval under sub-paragraph (1) must locate the cables above the culvert.	Rev 2
Schedule 11 – Paragraph 60	Internal Drainage Board	Amendments to protective provisions made in response to comments from the King's Lynn	Insert: (5) If the Board intends to replace a culvert that is crossed Work No. 7 or 8, and the replacement of the culvert will reasonably require the relocation of Work No. 7 or 8 either above or below	Rev 2

Location	Request	Rationale	Summary of Change	Relevant doc version	
		Drainage Board (note that the protective provisions are still under negotiation)	the new culvert, the Board must provide the undertaker with 28 days written notice of its intention to replace the culvert and— (a) the undertaker must, within 28 days of receiving the notice, advise the Board of the timescale it requires to relocate Work No. 7 or 8 and the specifications for the relocated Work No. 7 or 8; and (b) must take all reasonable steps to relocate Work No. 7 or 8 within the timescale advised to the Board. Insert: (8) If the undertaker does not comply with the requirements set out in sub-paragraph (5)(a) within 28 days or the timescale specified under paragraph (5)(b), as applicable, the Board must not commence any works to replace the culvert within 6 metres of Work No. 7 or 8 before the matter has been determined under paragraph 65.		
Schedule 11 Paragraph 67	0	Amendments to protective provisions made in response to updated protective provisions being received from Anglian Water and minor corrections (note that the protective provisions are still under negotiation)	 66.62. For the protection of Anglian Water, the following provisions shall, unless otherwise agreed in writing between the undertaker and Anglian Water, have effect. 67.63. In this Part of this Schedule— "alternative apparatus" means alternative apparatus adequate to enable Anglian Water to fulfil its statutory functions in no less efficient a manner than previously; "Anglian Water" means Anglian Water Services Limited (company number 02366656); "apparatus" means any: 	Rev 2	

Location	Request	Rationale	Summary of Change	Relevant doc version
			(a) works, mains, pipes or other apparatus belonging to or maintained by Anglian Water for the purposes of water supply and sewerage-and;	
			(b) (a) any drain or works vested in Anglian Water under The the Water Industry Act 1991;	
			(c) (b) any sewer which is so vested or is the subject of a notice of intention to adopt given under section 102-(4) of The-the Water Industry Act 1991 or an agreement to adopt made under section 104 of that Act;	
			(d) any drainage system constructed for the purpose of reducing the volume of surface water entering any public sewer belonging to Anglian water; and	
			(e) includes a sludge main, disposal main or sewer outfall and any manholes, ventilating shafts, pumps or other accessories forming part of any sewer, drain,— or works (within the meaning of section 219 of that Act) and any structure in which apparatus is or is to be lodged or which gives or will give access to apparatus;	
			and in this definition, expressions and words used in this definition and defined in section 219 (general interpretation) of the Water Industry Act 1991 have the same meaning as in that Act;	
			"functions" includes powers and duties;	
			"in" in a context referring to apparatus or alternative apparatus in land includes a reference to apparatus or alternative apparatus under, over or upon land; and	

Location	Request	Rationale	Summary of Change	Relevant doc version
			"plan" includes sections all designs, drawings, specifications and method statements, method statements, soil reports, programmes, calculations, risk assessments and other documents that are reasonably necessary properly and sufficiently to describe the works to be executed. On street apparatus	
			68. This Part of this Schedule does not apply to apparatus in respect of which the relations between the undertaker and Anglian Water are regulated by the provisions of Part 3 of the 1991 Act. Apparatus in stopped up streets	
			69. —(1) Where any street is stopped up under article 11 (power to alter layout, etc., of streets), where Anglian Water has apparatus in the street or accessed by virtue of the street, it has the same powers and rights in respect of that apparatus as it enjoyed immediately before the stopping up and the undertaker must grant to Anglian Water legal easements reasonably satisfactory to Anglian Water in respect of such apparatus and access to it, but nothing in this paragraph affects any right of the undertaker or of Anglian Water to require the removal of that apparatus under paragraph 72 or the power of the undertaker to carry out works under paragraph 74.	
			(2) Regardless of the temporary stopping up or diversion of any highway under the powers conferred by article 13 (temporary prohibition or restriction of use of streets and	

Location	Request	Rationale	Summary of Change	Relevant doc version
			public rights of way), Anglian Water is at liberty at all times to take all necessary access across any such stopped up highway and to execute and do all such works and things in, upon or under any such highway as may be reasonably necessary or desirable to enable it to maintain any apparatus which at the time of the stopping up or diversion was in that highway. Protective works to buildings	
			70. The undertaker, in the case of the powers conferred by article 20 (protective work to buildings), must not exercise those powers so as to obstruct or render less convenient the access to any apparatus without the written consent of Anglian Water (such consent not to be unreasonably withheld or delayed). Acquisition of land	
			71. Regardless of any provision in this Order or anything shown on the land plans, the undertaker must not acquire any apparatus otherwise than by agreement. Removal of apparatus	
			72.—(1) If, in the exercise of the powers conferred by this Order, the undertaker acquires any interest in any land in which any apparatus is placed or requires that Anglian Water's apparatus is relocated or diverted, that apparatus must not be removed under this Part of this Schedule, and any right of Anglian Water to	

Location	Request	Rationale	Summary of Change	Relevant doc version
			maintain that apparatus in that land must not be extinguished, until	
			(a) alternative apparatus has been constructed and is in operation to the reasonable satisfaction of Anglian Water in accordance with sub-paragraphs (2) to 0; and	
			(b) facilities and rights have been secured for that alternative apparatus in accordance with paragraph 73.	
			(2) If, for the purpose of executing any works in, on or under any land purchased, held, appropriated or used under this Order, the undertaker requires the removal of any apparatus placed in that land, the undertaker must give to Anglian Water 28 days' written notice of that requirement, together with a plan of the work proposed, and of the proposed position of the alternative apparatus to be provided or constructed and in that case (or if in consequence of the exercise of any of the powers conferred by this Order an undertaker reasonably needs to remove any of its apparatus) the undertaker must, subject to sub-paragraph 0, afford to Anglian Water the necessary facilities and rights for the construction of alternative apparatus in other land of the undertaker and subsequently for the maintenance of that apparatus.	
			(3) If alternative apparatus or any part of such apparatus is to be constructed elsewhere than in other land of the undertaker, or the undertaker is unable to afford such facilities and rights as are	

Location	Request	Rationale	Summary of Change	Relevant doc version
			mentioned in sub-paragraph (2) in the land in which the alternative apparatus or part of such apparatus is to be constructed Anglian Water must, on receipt of a written notice to that effect from the undertaker, as soon as reasonably possible use its best endeavours to obtain the necessary facilities and rights in the land in which the alternative apparatus is to be constructed.	
			(4) Any alternative apparatus to be constructed in land of the undertaker under this Part of this Schedule must be constructed in such manner and in such line or situation as may be agreed between Anglian Water and the undertaker or in default of agreement settled by arbitration in accordance with article 46 (arbitration).	
			(5) Anglian Water must, after the alternative apparatus to be provided or constructed has been agreed or settled by arbitration in accordance with article 46, and after the grant to Anglian Water of any such facilities and rights as are referred to in subparagraphs (2) or 0, proceed without unnecessary delay to construct and bring into operation the alternative apparatus and subsequently to remove any apparatus required by the undertaker to be removed under the provisions of this Part of this Schedule.	
			(6) Regardless of anything in sub-paragraph 0, if Anglian Water gives notice in writing to the undertaker that it desires the undertaker to execute any work, or part of any work in connection with the construction or removal of apparatus in any land of the undertaker or to the extent that Anglian Water fails to proceed with that work in accordance with sub-paragraph 0 or the undertaker and Anglian Water otherwise agree, that work, instead of being	

Location	Request	Rationale	Summary of Change	Relevant doc version
			executed by Anglian Water, must be executed by the undertaker without unnecessary delay under the superintendence, if given, and to the reasonable satisfaction of Anglian Water.	
			(7) If Anglian Water fails either reasonably to approve, or to provide reasons for its failure to approve along with an indication of what would be required to make acceptable, any proposed details relating to required removal works under sub-paragraph (2) within 28 days of receiving a notice of the required works from the undertaker, then such details are deemed to have been approved. For the avoidance of doubt, any such "deemed consent" does not extend to the actual undertaking of the removal works, which shall remain the sole responsibility of Anglian Water or its contractors.	
			(8) Whenever alternative apparatus is to be or is being substituted for existing apparatus, the undertaker shall, before taking or requiring any further step in such substitution works, use best endeavours to comply with Anglian Water's reasonable requests for a reasonable period of time to enable Anglian Water to:	
			(a) make network contingency arrangements; or	
			(b) bring such matters as it may consider reasonably necessary to the attention of end users of the utility in question.	
			Facilities and rights for alternative apparatus	
			73. —(1) Where, in accordance with the provisions of this Part of this Schedule, the undertaker affords to a utility undertaker	

Location	Request	Rationale	Summary of Change	Relevant doc version
			facilities and rights for the construction and maintenance in land of the undertaker of alternative apparatus in substitution for apparatus to be removed, those facilities and rights are to be granted upon such terms and conditions as may be agreed between the undertaker and Anglian Water or in default of agreement settled by arbitration in accordance with article 46 (arbitration).	
			(2) If the facilities and rights to be afforded by the undertaker in respect of any alternative apparatus, and the terms and conditions subject to which those facilities and rights are to be granted, are in the opinion of the arbitrator less favourable on the whole to Anglian Water than the facilities and rights enjoyed by it in respect of the apparatus to be removed and the terms and conditions to which those facilities and rights are subject, the arbitrator must make such provision for the payment of compensation by the undertaker to Anglian Water as appears to the arbitrator to be reasonable having regard to all the circumstances of the particular case.	
			(3) Such facilities and rights as are set out in this paragraph are deemed to include any statutory permits granted to the undertaker in respect of the apparatus in question, whether under the Environmental Permitting Regulations 2010 or other legislation.	



Retained apparatus

74.—(1) Not less than 28 days before starting the execution of any works in, on or under any land purchased, held, appropriated or used under this Order that are near to, or will or may affect, any apparatus (or any means of access to it) the removal of which has not been required by the undertaker under paragraph (2), the undertaker must submit to Anglian Water a plan of the works to be executed.

The undertaker shall not interfere with, build over or near to any apparatus within the Order Land or execute the placing, installation, bedding, packing, removal, connection or disconnection of any apparatus, or carry out any filling around the apparatus (where the apparatus is laid in a trench) within the standard protection strips which are the strips of land falling within the following distances to either side of **64**. the medial line of any relevant apparatus;

- (a) 2.25 metres where the diameter of the pipe is less than 150 millimetres;
- (b) 3 metres where the diameter of the pipe is between 150 and 450 millimetres:
- (c) 4.5 metres where the diameter of the pipe is between 450 and 750 millimetres; and
- (d) 6 metres where the diameter of the pipe exceeds 750 millimetres.

unless otherwise agreed in writing with Anglian Water, such agreement not to be unreasonably withheld or delayed, and such provision being brought to the attention of any agent or contractor responsible for carrying out any work on behalf of the undertaker in writing.



Location	Request	Rationale	Summary of Change	Relevant doc version

- 65. The alteration, extension, removal or re-location of any apparatus shall not be implemented until
 - any requirement for any permits under the Environmental Permitting (England and Wales) Regulations 2016 or other legislation and any other associated consents are obtained by the undertaker, and any approval or agreement required from Anglian Water on alternative outfall locations as (a) a result of such re-location are approved, such approvals from Anglian Water not to be unreasonably withheld or delayed; and
- (2) (b)the undertaker has made the appropriate application required under the Water Industry Act 1991 together with a plan and section of the works proposed and Anglian Water has agreed all of the contractual documentation required under the Water Industry Act 1991, such agreement not to be unreasonably withheld or delayed; and such works to be carried out only in accordance with the plan, section and description submitted Those works must be executed only in accordance with the plan submitted under sub-paragraph (1) and in accordance with such reasonable requirements as may be made in accordance with sub-paragraph 0 by Anglian Water for the alteration or otherwise for the protection of the apparatus, or for securing access to it. In the situation, where in exercise of the powers conferred by the, and Anglian Water is entitled to watch and inspect the execution of those works.

				V
Location	Request	Rationale	Summary of Change	Relevant doc version
			(3) Any requirements made by Anglian Water under sub- paragraph (2) must be made within a period of 21 days beginning with the date on which a plan under sub-paragraph (1) is submitted to it.	
			(4) If Anglian Water in accordance with sub-paragraph 0 and in consequence of the works proposed by the undertaker, reasonably requires the removal of any apparatus and gives written notice to the undertaker of that requirement, paragraphs 72 to 73 and 75 to 77 apply as if the removal of the apparatus had been required by the undertaker under paragraph (2).	
			(5) Nothing in this paragraph precludes the undertaker from submitting at any time or from time to time, but in no case less than 28 days before commencing the execution of any works, a new plan instead of the plan previously submitted, and having done so the provisions of this paragraph apply to and in respect of the new plan.	
			(6) The undertaker is not required to comply with sub-paragraph (1) in a case of emergency but in that case must give to Anglian Water notice as soon as is reasonably practicable and a plan of those works as soon as reasonably practicable subsequently and must comply with sub-paragraph (2) in so far as is reasonably practicable in the circumstances, using its reasonable endeavours to keep the impact of those emergency works on Anglian Water's apparatus, on the operation of its water and sewerage network and on end-users of the services Anglian Water provides to a minimum.	

MX	
Relevant	
doc	
version	

Location Request Rationale Summary of Change

(7) For the purposes of sub-paragraph (1) and without prejudice to the generality of the principles set out in that sub-paragraph, works are deemed to be in land near Anglian Water's

Order, the undertaker acquires any interest in any land in which apparatus is placed and such apparatus is to be relocated, extended, removed or altered in any way, an alteration or extension must not take place until Anglian Water has established to its reasonable satisfaction, contingency arrangements 66. in order to conduct its functions for the duration of the works to relocate, extend, remove or alter the apparatus, 67, Regardless of any provision in this Order or anything shown on any plan, the undertaker must not acquire any apparatus otherwise than by agreement with Anglian Water, and before extinguishing any existing rights for Anglian Water to use, keep, inspect, renew and maintain its apparatus in the Order land. the undertaker shall, with the agreement of Anglian Water, create a new right to use, keep, inspect, renew and maintain the apparatus that is reasonably convenient for Anglian Water such agreement not to be unreasonably withheld or delayed, and to be subject to arbitration under article 45 (arbitration).

68. If in consequence of the exercise of the powers conferred by the Order the access to any apparatus is materially obstructed the undertaker shall provide such alternative means of access to such apparatus as will enable Anglian Water to maintain or use the apparatus no less effectively than was possible before such obstruction.

69. If in consequence of the exercise of the powers conferred by the Order, previously unmapped sewers, lateral drains or other

Location	Request	Rationale	Summary of Change	Relevant doc version
			apparatus belonging to Anglian Water are identified by the undertaker, notification of the location of such assets will immediately be given to Anglian Water and afforded the same protection as other Anglian Water apparatus apparatus (where it is a pipe) if those works fall within the following distances measured from the medial line of such apparatus:	
			(a) 4 metres where the diameter of the pipe is less than 250 millimetres;	
			(b) 5 metres where the diameter of the pipe is between 250 and 400 millimetres, and	
			(c) a distance to be agreed on a case by case basis and before the submission of the Plan under sub-paragraph (1) is submitted where the diameter of the pipe exceeds 400 millimetres.	
			Expenses and costs	
			75 .—(1) Subject to the following provisions of this paragraph, the undertaker must repay to Anglian Water all expenses reasonably incurred by Anglian Water in, or in connection with, the inspection, removal, alteration or protection of any apparatus or the construction of any new apparatus which may be required in consequence of the execution of any such works as are referred to in this Part of this Schedule.	
			(2) There must be deducted from any sum payable under subparagraph (1) the value of any apparatus removed under the provisions of this Part of this Schedule and which is not re-used	

Location	Request	Rationale	Summary of Change	Relevant doc version
			as part of the alternative apparatus that value being calculated after removal.	
			(3) If in accordance with the provisions of this Part of this Schedule—	
			 (a) apparatus of better type, of greater capacity or of greater dimensions is placed in substitution for existing apparatus of worse type, of smaller capacity or of smaller dimensions; or 	
			(b) apparatus (whether existing apparatus or apparatus substituted for existing apparatus) is placed at a depth greater than the depth at which the existing apparatus was situated,	
			and the placing of apparatus of that type or capacity or of those dimensions or the placing of apparatus at that depth, as the case may be, is not agreed by the undertaker or, in default of agreement, is not determined by arbitration in accordance with article xx54 (arbitration) to be necessary, then, if such placing involves cost in the construction of works under this Part of this Schedule exceeding that which would have been involved if the apparatus placed had been of the existing type, capacity or dimensions, or at the existing depth, as the case may be, the amount which apart from this sub-paragraph would be payable to Anglian Water by virtue of subparagraph (1) must be reduced by the amount of that excess.	
			(4) For the purposes of sub-paragraph 0—	
			(c) an extension of apparatus to a length greater than the length of existing apparatus is not to be treated as a	

Location	Request	Rationale	Summary of Change	Relevant doc version
			placing of apparatus of greater dimensions than those of the existing apparatus; and	
			(d) where the provision of a joint in a pipe or cable is agreed, or is determined to be necessary, the consequential provision of a jointing chamber or of a manhole is to be treated as if it also had been agreed or had been so determined.	
			76.70. If for any —(1) Subject to sub-paragraphs (2) and 0, if by reason or in consequence of the construction of any of the such works referred to in paragraphs 65 to 67 and 69 above 70 or 72(2), or by reason of any subsidence resulting from such development or works, any damage is caused to any apparatus or alternative apparatus (other than apparatus the repair of which is not reasonably necessary in view of its intended removal for the purposes of those works) or property of Anglian Water, or there is any interruption in any service provided, or in the supply of any goods, by Anglian Water, the undertaker shall, must—	
			 (a) bear and pay the cost reasonably incurred by Anglian Water in making good any such damage or restoring the supply; and 	
			(b) make reasonable compensation to Anglian Water for any other expenses, loss, damages, penalty or costs incurred by Anglian Water-,	
			by reason or in consequence of any such damage or interruption.	
			(2) The fact that any act or thing may have been done by Anglian Water on behalf of the undertaker or in accordance with a plan approved by Anglian Water or in accordance with any	

Location	Request	Rationale	Summary of Change	Relevant doc version
			requirement of Anglian Water or under its supervision does not, subject to sub-paragraph 0, excuse the undertaker from liability under the provisions of sub-paragraph (1) unless Anglian Water fails to carry out and execute the works properly with due care and attention and in a skilful and professional like manner or in a manner that does not accord with the approved plan.	
			(3) Nothing in sub-paragraph (1) imposes any liability on the undertaker with respect to any damage or interruption to the extent that it is attributable to the unlawful or unreasonable act, neglect or default of Anglian Water, its officers, servants, contractors or agents.	
			(4) Anglian Water must give the undertaker reasonable notice of any such claim or demand and no settlement or compromise is to be made, without the consent of the undertaker (such consent not to be unreasonably withheld or delayed) who, if withholding such consent, has the sole conduct of any settlement or compromise or of any proceedings necessary to resist the claim or demand. Cooperation	
			77. Where in consequence of the proposed construction of any of the authorised development, the undertaker or Anglian Water requires the removal of apparatus under paragraph 72(2) or Anglian Water makes requirements for the protection or alteration of apparatus under paragraph 74, the undertaker must use all reasonable endeavours to co-ordinate the execution of the works in the interests of safety and the efficient and economic execution of the authorised development and taking into account the need to ensure the safe and efficient operation of Anglian Water's	

	_			
Location	Request	Rationale	Summary of Change	Relevant doc version
			undertaking, using existing processes where requested by Anglian Water, provided it is appropriate to do so, and Anglian Water must use all reasonable endeavours to co-operate with the undertaker for that purpose.	
			78. Where the undertaker identifies any apparatus which may belong to or be maintainable by Anglian Water but which does not appear on any statutory map kept for the purpose by Anglian Water, it shall inform Anglian Water of the existence and location of the apparatus as soon as reasonably practicable.	
			79. Nothing in this Part of this Schedule affects the provisions of any enactment or agreement regulating the relations between the undertaker and Anglian Water in respect of any apparatus laid or erected in land belonging to the undertaker on the date on which this Order is made.	
			80. The undertaker and Anglian Water may by written agreement substitute any period of time for those periods set out in this Part of this Schedule. 71. To the extent (but not greater) that Anglian Water has not used its reasonable endeavours to mitigate and minimise in whole or in part any costs, expenses, loss, demands, and penalties to which the provisions of this Part apply, that amount of such costs, expenses, loss, demands and penalties shall not be recoverable from the undertaker. If requested to do so by the undertaker, Anglian Water shall provide an explanation of how any claim has been minimised. The undertaker shall only be liable under paragraph 70 for claims reasonably incurred by Anglian Water.	

Location	Request	Rationale	Summary of Chang	ge			Relevant doc version
Schedule 12 – Paragraph 1	Applicant	Correction	Interpretation of Schedule 12 1. In this Schedule 12—		Rev 2		
Schedule 12 – Paragraph 2	Relevant Planning Authorities	Correction	application is received (b) the day immedinformation has been paragraph (2); or	nsent, agreement ng consent, agre requirement) the aker of their decis ne (9) weeks beg ediately following ed by the authorit ediately following n supplied by the period as may be relevant authority	or applement of relevantion on the time of time of the time of tim	roval required by a pr approval in t authority must give the application with— which the which further aker under sub-	Rev 2
Schedule 13 – Documents and plans to be certified – Table 10	Applicant	Consequential amendments as a result of new definitions in Article 2 and Deadline 1 submissions. The carbon capture and export readiness reserve space plan will be submitted at	access and public rights of way plans book of reference	(2) Document reference 2.4	(3) Revi sion num ber 42	(4) Date June 2022 March 2023 June 2022 March	Rev 2
		Deadline 2.				2023	

1

104 Schedule	of Changes			νV
Location	Request	Rationale	Summary of Change	Relevant doc version
			carbon capture and export readiness reserve	

carbon capture and export readiness reserve space plan			
combined heat and power statement	7.6	1	June 2022
design and access statement	7.5	1	June 2022
environmental statement	6.1, 6.2	1	June 2022
environmental statement figures	6.3	12	June 2022 March 2023
environmental statement appendices	6.4	1 2	June 2022 March 2023
flood risk assessment	6.4 (ES Appendix 12A)	1	June 2022
land plans	2.2	1 2	June 2022 March 2023
outline construction environmental management plan	7.12	42	June 2022 March 2023
outline construction traffic	6.4 (ES Appendix 6A)	42	June 2022 March 2023

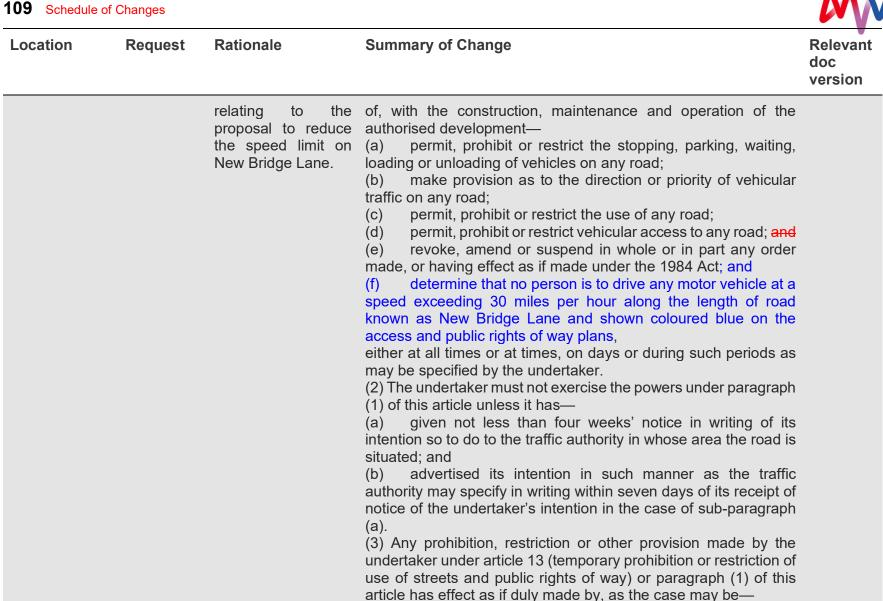
M	N
Releva doc	int

Location	Request	Rationale	Summary of Change				Relevant doc version
			management plan				
			outline drainage strategy	6.4 (ES Appendix 12F)	42	June 2022 March 2023	
			outline employment and skills strategy	7.8	1	June 2022	
			outline fire prevention plan	7.10	1	June 2022	
			outline flood emergency management plan	7.9	12	June 2022 March 2023	
			outline landscape and ecology strategy	6.3 (ES Figure 3.14)	1	June 2022	
			outline landscape and ecology management plan	7.7	1	June 2022	
			outline lighting strategy	6.4 (ES Appendix 3B)	1	June 2022	
			Outline local air quality monitoring strategy	9.21	1	March 2023	
			outline odour management plan	7.11	42	June 2022 March 2023	

Location	Request	Rationale	Summary of Change			Relevant doc version	
			operational noise management plan	6.4 (ES Appendix 7D)	42	June 2022-March 2023	
			outline operational traffic management plan	7.15	12	June 2022 -March 2023	
			outline operational travel plan	6.4 (ES Appendix 6C)	1	June 2022	
			works plans	2.3	1	June 2022	
Schedule 15 – Paragraph 1	Applicant	Correction 1.—(1) The primary objective of these Arbitration Rules is to achieve a fair, impartial, final and binding award on the substantive difference between the parties (save as to costs) within 4 months from the date the arbitrator is appointed pursuant to article 46-45 of the Order.				Rev 2	
Deadline 3 (25	April 2023)						
Article 2 - Interpretation	- Applicant		"flood risk activity" h Permitting (England			in the Environmental s 2016(a);	Rev 3
Article 2 – Interpretation	Applicant	New definition required as a consequence of amendments to	name identified in certified by the Sec	in Table 10 of retary of State as	Schede the o	s the document of that ule 13 and which is utline biodiversity net	Rev 3

				- W -
Location	Request	Rationale	Summary of Change	Relevant doc version
		Requirement 6 to demonstrate the Applicant's commitment to biodiversity net gain for the authorised development		
Article 2 – Interpretation	Applicant	New definition required as a consequence of amendments to Requirement 28 in relation to the decommissioning of the authorised development	"outline decommissioning plan" means the document of that name identified in Table 10 of Schedule 13 and which is certified by the Secretary of State as the outline decommissioning plan for the purposes of this Order;	Rev 3
Article 6 – Disapplicatio n of legislative provisions	Environme nt Agency		6.—(1) The following provisions do not apply in relation to the construction of any work or the carrying out of any operation required for the purposes of, or in connection with, the construction, operation or maintenance of any part of the authorised development— (a) section 24 (restriction on abstraction) of the Water Resources Act 1991(a); (b) the provisions of any byelaws made under, or having effect as if made under, paragraphs 5, 6 or 6A of Schedule 25 to the Water Resources Act 1991; (c) section 23 of the Land Drainage Act 1991 (prohibition of obstructions etc. in watercourses);	Rev 3

Location	ocation Request Rationale Summary of Change		Summary of Change	Relevant doc version
			(d) the provisions of any byelaws made under section 66 of the Land Drainage Act 1991 (powers to make byelaws); and (e) the provisions of the Neighbourhood Planning Act 2017(b) insofar as they relate to temporary possession of land under articles 31 (temporary use of land for carrying out the authorised development) and 32 (temporary use of land for maintaining the authorised development) of this Order. (2) Regulation 12 (requirement for environmental permit) of the Environmental Permitting (England and Wales) Regulations 2016 does not apply in respect of any flood risk activity carried out under the powers conferred by this order.	
Article 9(2)	ExA	Correction	 (2) The provisions are— (a) article 23 (compulsory acquisition of land); (b) article 25 (compulsory acquisition of rights and imposition of restrictive covenants); (c) article 26 (acquisition of subsoil only); (d) article 27 (private rights); (e) article 28 (power to override easements and other rights); (e)(f) article 31 (rights under or over streets); (f)(g) article 32 (temporary use of land for carrying out the authorised development); (g)(h) article 33 (temporary use of land for maintaining the authorised development); and (h)(i) article 34 (statutory undertakers). 	Rev 3
Article 17 – Traffic regulation measures	Applicant	result of discussions between the	17.—(1) Subject to the provisions of this article and the consent of the traffic authority in whose area the road concerned is situated, the undertaker may, in so far as may be expedient or necessary for the purposes of or in connection, or in consequence	Rev 3



Location	Request	Rationale	Summary of Change	Relevant doc version
			(a) the traffic authority in whose area the road is situated as a traffic regulation order under the 1984 Act; or (b) the local authority in whose area the road is situated as an order under section 32 (power of local authorities to provide parking places) of the 1984 Act, and the instrument by which it is effected is deemed to be a traffic order for the purposes of Schedule 7 to the Traffic Management Act 2004 (road traffic contraventions subject to civil enforcement)(). (4) No speed limit imposed by or under this Order applies to vehicles falling within regulation 3(4) of the Road Traffic Exemptions (Special Forces) (Variation and Amendment) Regulations 2011 when used in accordance with regulation 3(5) of those regulations. (4)(5) In this article— (a) subject to sub-paragraph (b) expressions used in this article and in the 1984 Act have the same meaning; and (b) a "road" means a road that is a public highway maintained by and at the expense of the traffic authority.	
Signature block	Applicant	•	Secretary of State for Business, Energy and Industrial Strategy Energy Security and Net Zero Address Title Date Department for Business, Energy and Industrial Strategy Energy Security and Net Zero	Rev 3

Location	Request	Rationale	Summary of Change	Relevant doc version
	Applicant	Clarification	In the County of Cambridgeshire	Rev 3
Authorised Development			Work No. 10 – comprising associated development, being an acoustic fence.	
Schedule 2 – Requirements – Paragraph 3	CCC	the minimum (´ chimney height is n	3. The elements of the authorised development listed in column (1) of the table Table 11 in Schedule 14 (design parameters) must not exceed the maximum and minimum dimensions and levels set out in relation to that element in columns (3) to (5 6) of that table.	Rev 3
Schedule 3 – Requirements Paragraph 6	Applicant	Amendment to reflect the submission of an outline biodiversity net gain strategy in response to comments made by	6.—(1) No part of the authorised development may commence until a biodiversity net gain strategy has been submitted to and approved by the relevant planning authority, in consultation with the relevant statutory nature conservation body.	Rev 3
			(2) The biodiversity net gain strategy must be substantially in accordance with the outline biodiversity net gain strategy.	
		the host authorities and other stakeholders	(3) The biodiversity net gain strategy must be implemented as approved under sub-paragraph (1).	
Schedule 2 -	Cambridge	Clarification	Highway works access	Rev 3
Requirements – Paragraph 7	shire County Council	unty ISH2	7.—(1) Construction of any new permanent or temporary means of access to a highway, or alteration of an existing means of access to a highway, or other works to alter the layout of a highway, must not commence until an access a plan for that	

TIE Concadic of Gridinges				
Location	Request	Rationale	Summary of Change	Relevant doc version
			access or other work has been submitted to and approved by the relevant highway authority.	
			(2) No part of Work No. 4A or 4B may commence until written details of the access improvements for that Work No. have been submitted to and approved by the relevant planning highway authority.	
			(3) No part of Work No. 4B may commence until written details for that Work No. have been submitted to and approved by the relevant planning authority in consultation with the relevant highway authority.	
			(3)-(4) Any new permanent or temporary means of access to a highway, or alteration of an existing means of access to a highway, or other works to alter the layout of a highway The highway accesses must be constructed or altered in accordance with the approved details approved pursuant to sub-paragraph (1).	
			(5) Work No. 4A must be constructed in accordanc with the details approved pursuant to sub-paragraph (2).	
			(6) Work No. 4B must be constructed in accordance with the details approved pursuant to sub-paragraph (3).	
Schedule 2 – Requirements – Paragraph 8 - Drainage Strategy	Environme nt Agency		8.—(1) No part of Work No. 1, 1A, 1B, 2A, 2B, 4A, 4B, 6A, 6B and 9 may commence until written details of the drainage strategy for that Work No. has been submitted to and approved	

Location	Request	Rationale	Summary of Change	Relevant doc version
		of management plans that fall within	by the relevant planning authority in consultation with Anglian Water in respect of any discharge to a public sewer.	
		the scope of the EA's remit	(2) The written details submitted for approval must be substantially in accordance with the outline drainage strategy.	
			(3) The relevant planning authority must consult with Anglian Water in respect of any discharge to a public sewer before approving any drainage strategy submitted under sub-paragraph (1).	
			(4) The relevant planning authority must consult with the Environment Agency before approving any drainage strategy submitted under sub-paragraph (1).	
			(3)-(5) The drainage strategy must be implemented as approved under sub–paragraph (1).	
Schedule 2 – Requirements – Paragraph 9 – Contaminatio n and Groundwater	Environme nt Agency	Added requirement that the EA be consulted by the relevant planning authority in respect of management plans that fall within the scope of the	9.—(1) No part of the authorised development may commence until a scheme (which may be included in the construction environmental management plan to be submitted under requirement 10) to deal with the contamination of any land (including groundwater) for that part, which is likely to cause significant harm to persons or significant pollution of controlled waters or the environment has been submitted to and approved in writing by the relevant planning authority.	Rev 3
		EA's remit	(2) The scheme must include an investigation and assessment report, prepared by a specialist consultant, to identify the extent of any contamination and any remedial measures to be taken to render the land fit for its intended purpose, together with a	

Location	Request	Rationale	Summary of Change	Relevant doc version
			management plan which sets out long-term measures with respect to any contaminants remaining on the site.	
			(3) The relevant planning authority must consult with the Environment Agency before approving a scheme under subparagraph (1).	
			(4) Any remedial measures must be carried out in accordance with the approved scheme.	
Requirements - Paragraph 10 -	Environme nt Agency		10.—(1) No part of the authorised development may commence until a construction environmental management plan for that part has been submitted to and approved by the relevant planning authority.	Rev 3
Construction Environmenta I Management Plan			(2) The construction environmental management plan submitted for approval must be substantially in accordance with the outline construction environmental management plan.	
			(3) The relevant planning authority must consult with the Environment Agency before approving the construction environmental management plan.	
			(2)-(4) All construction works associated with the authorised development must be undertaken in accordance with the approved construction environmental management plan unless otherwise agreed with the relevant planning authority.	
Schedule 2 – Requirements	Environme nt Agency		13.—(1) Prior to the date of final commissioning, a flood emergency management plan for Work Nos. 1, 1A, 1B, 2A, 2B	

Location	Request	Rationale	Summary of Change	Relevant doc version
Paragraph13 - Flood		consulted by the relevant planning	and 9 must be submitted to the relevant planning authority for approval.	
emergency management plan		authority in respect of management plans that fall within the scope of the	(2) The flood emergency management plan for Work Nos. 1, 1A, 1B, 2A and 2B submitted for approval must be substantially in accordance with the outline flood emergency management plan.	
		EA's remit	(3) The flood emergency management plan for Work No. 9 submitted for approval must be substantially in accordance with the outline Walsoken Substation flood emergency management plan.	
			(4) The relevant planning authority must consult with the Environment Agency before approving any flood emergency management plan submitted under sub-paragraph (1).	
			(4)-(5) The flood emergency management plans submitted and approved under sub–paragraph (1) must be implemented as approved and remain in place throughout the operation of the authorised development unless otherwise agreed by the relevant planning authority.	
Schedule 2 – Requirements – Paragraph 14 – Waste hierarchy scheme	Environme nt Agency	Added requirement that the EA be consulted by the relevant planning authority in respect of management plans that fall within		

Location	Request	Rationale		Summary of Change	Relevant doc version
			of the	(2) The waste hierarchy scheme must include details of—	
		EA's remit		(a) how waste transfer notes and weighbridge data detailing the sources of the residual waste will be collected and retained;	
				(b) the types of waste and permitted EWC codes to be accepted at the authorised development as specified by the Environmental Permit;	
				(c) how waste delivered to the authorised development will be checked to ensure compliance with the permitted EWC codes;	
				(d) arrangements for ensuring that commercial suppliers deliver only those EWC codes which are permitted; and	
				(e) records are to be kept for the purposes of demonstrating compliance with the waste hierarchy scheme and for allowing inspection of such records by the relevant planning authority.	
				(3) The relevant planning authority must consult with the Environment Agency before approving any scheme submitted under sub-paragraph (1).	
				(3)-(4) The waste hierarchy scheme must be implemented as approved under sub–paragraph (1).	
Schedule 2 – Requirements – Paragraph 16 – Odour	Environme nt Agency	that the consulted	EA be by the planning	16.—(1) Prior to commissioning of any part of Work No. 1, an odour management plan must be submitted to the relevant planning authority for approval. The odour management plan	Rev 3

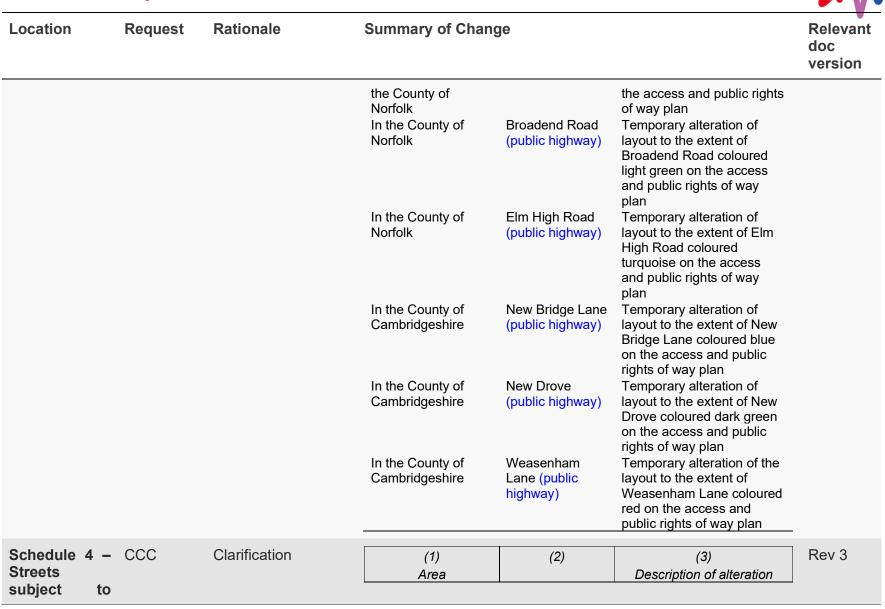
Location	Request	Rationale	Summary of Change	Relevant doc version
management plan		plans that fall within	submitted for approval must be substantially in accordance with the outline odour management plan.	
		the scope of the EA's remit	(2) The relevant planning authority must consult with the Environment Agency before approving the odour management plan.	
			(3) The odour management plan must be implemented as approved under sub–paragraph (1).	
Schedule 2 – Requirement 18 – Lighting Strategy	Applicant	Correction	18.—(1) Prior to the installation of any permanent lighting for the authorised development, a written scheme for the management and mitigation of artificial light emissions for that part of the authorised development has been must be submitted to and approved by the relevant planning authority. The lighting strategy submitted for approval must be substantially in accordance with the outline lighting strategy.	Rev 3
Schedule 2 – Requirement 19 – Noise Management	Borough Council of Kings Lynn and West Norfolk and Environme nt Agency	management plan to be approvide prior to the commencements of works at the Walsoken Substation. Added requirement	(4) Prior to the date of final commissioning of any part of Work No. 1, 1A, 2A, and 2B and 9(a), an operational noise management plan for that part must be submitted to and approved by the relevant planning authority. The operational noise management plan submitted for approval must be substantially in accordance with the outline operational noise management plan. 19.—(1) No part of Work No. 4A may commence until the	Rev 3
		that the EA be	residential use at plot numbers 11/4a and 11/4b shown on the	

Location	Request	Rationale	Summary of Change	Relevant doc version
			land plans and described in the book of reference has ceased unless otherwise agreed by the relevant planning authority.	
		authority in respect of management plans that fall within the scope of the EA's remit	(2) Plot numbers 11/4a and 11/4b shown on the land plans and described in the book of reference must not be used for residential purposes until the authorised development has been decommissioned in accordance with requirement 28 unless otherwise agreed by the relevant planning authority.	
			(3) No part of Work No. 4A may commence until Work No. 10 has been constructed. Work No. 10 must be maintained until the authorised development has been decommissioned in accordance with requirement 28 unless otherwise agreed by the relevant planning authority.	
			(4) Prior to the date of final commissioning of any part of Work No. 1, 1A, 2A, and 2B and 9(a), an operational noise management plan for that part must be submitted to and approved by the relevant planning authority.	
			(5) The operational noise management plan submitted for approval must be substantially in accordance with the outline operational noise management plan.	
			(6) The relevant planning authority must consult with the Environment Agency before approving the operational noise management plan.	
			(5)-(7) The operational noise management plan must be implemented as approved under sub–paragraph (4).	



Location	Request	Rationale	Summary of Change	Relevant doc version	
Requirements - Paragraph 16 - Odour	Environme nt Agency	that the EA be consulted by the relevant planning	25.—(1) No later than the date that is 18 months after the date of final commissioning, the undertaker must submit to the relevant planning authority for its approval a report ("the CHP review") updating the CHP assessment.		
management plan		authority in respect of management	(2) The CHP review submitted must—		
		plans that fall within	the scope of the export of heat from Work No. 3, 3A and 3B at the time of	export of heat from Work No. 3, 3A and 3B at the time of	
			(b) include a list of actions (if any) that the undertaker is reasonably and practicably able to take (without material additional cost to the undertaker) to increase the potential for the export of heat from Work No. 3, 3A and 3B.		
			(3) The undertaker must take such actions as are included, within the timescales specified, in the approved CHP review.		
			(4) The relevant planning authority must consult with the Environment Agency before approving any CHP review.		
			(4)-(5) On each date (or the first date thereafter which is a working day) during the operation of Work No. 1 that is five years after the date on which it last submitted the CHP review or a revised CHP review to the relevant planning authority, the undertaker must submit to the relevant planning authority for its approval a revised CHP review.		
			(5)-(6) Sub-paragraphs (2) and (3) to (4) apply in relation to a revised CHP review submitted under sub-paragraph (4) (5) in		

	· ·						
Location	Location Request Rationale		Summary of Change			Relevant doc version	
			the same way as the submitted under sub-				
Schedule 2 – Requirements – Paragraph 27 – Local air quality monitoring strategy	Cambridge shire County council at ISH2	Amended at the request of CCC.	27.—(1) Prior to the date of final commissioning commencement of the authorised development, a local air quality monitoring strategy must be submitted to the relevant planning authority for approval. The local air quality monitoring strategy submitted for approval must be substantially in accordance with the outline local air quality monitoring strategy.		Rev 3		
Schedule 2 – Requirements – Paragraph 28 – Decommissio ning	Applicant	Amendment to reflect that the Applicant will submit an outline decommissioning plan at Deadline 4 in response to comments made by the host authorities and other stakeholders	28.—(1) Within 24 months of the permanent cessation of the commercial operation of the authorised development, the undertaker must submit to the relevant planning authority for its approval a decommissioning plan for Work Nos. 1, 1A, 1B, 2A, 2B and 9, including a timetable for its implementation and a decommissioning environmental management plan. (2) The decommissioning plan submitted for approval must be substantially in accordance with the outline decommissioning plan. (3) The plan submitted to and approved under sub–paragraph (1) must be implemented as approved unless otherwise agreed with the relevant planning authority.			Rev 3	
Schedule 3 – Streets subject to street works	CCC	Clarification	(1) Area In the County of Cambridgeshire and	(2) Street subject to alteration of layout A47 (public highway)	(3) Description of alteration Temporary alteration of layout to the extent of the A47 coloured light purple on	Rev 3	





Location Request Rationale **Summary of Change** Relevant ძიс

				doc version
permanent alteration of layout		Street subject to alteration of layout		
	In the County of Cambridgeshire	Algores Way (private street)	Permanent alteration of layout to the extent of Algores Way coloured yellow on the access and public rights of way plan including carriageway and footway widening and highway alteration works	
	In the County of Cambridgeshire	Cromwell Road (public highway)	Permanent alteration of layout to the extent of Cromwell Road coloured pink on the access and public rights of way plan including carriageway and footway widening and highway alteration works	
	In the County of Cambridgeshire	New Bridge Lane (public highway)	Permanent alteration of layout to the extent of New Bridge Lane coloured blue on the access and public rights of way plan including carriageway and footway widening and highway alteration works	
	In the County of Cambridgeshire	Salters Way (public highway)	Permanent alteration of layout to the extent of Salters Way coloured dark purple on the access and public rights of way plan including carriageway and	



Location	Request	Rationale	Summary of Chang	ge		Relevant doc version
					footway widening and highway alteration works	
Schedule 5 – Streets subject to temporary	CCC	Clarification	(1) Area	(2) Street subject to alteration of layout	(3) Description of alteration	Rev 3
alteration of layout			In the County of Cambridgeshire and the County of Norfolk	A47 (public highway)	Temporary alteration of layout to the extent of the A47 coloured light purple on the access and public rights of way plan	
			In the County of Norfolk	Broadend Road (public highway)	Temporary alteration of layout to the extent of Broadend Road coloured light green on the access and public rights of way plan	
			In the County of Norfolk	Elm High Road (public highway)	Temporary alteration of layout to the extent of Elm High Road coloured turquoise on the access and public rights of way plan	
			In the County of Cambridgeshire	New Bridge Lane (public highway)	Temporary alteration of layout to the extent of New Bridge Lane coloured blue on the access and public rights of way plan	
			In the County of Cambridgeshire	New Drove (public highway)	Temporary alteration of layout to the extent of New Drove coloured dark green	

124 Schedule of Changes

Location	Request	Rationale	Summary of Cha	nge		Relevant doc version
		Cambridgeshire La	Weasenham Lane (public highway)	on the access and public rights of way plan Temporary alteration of the layout to the extent of Weasenham Lane coloured red on the access and public rights of way plan		
Schedule 6 – Streets subject to street works – Table 4	CCC	Clarification	(1) Location In the County of Cambridgeshire	(2) Street New Bridge Lane (public highway)	(3) Description of relevant part of access Access to the area shown coloured orange and marked A8 on sheet 1 of the access and public rights of way plan to the extent that such access is or will be located within the public highway	Rev 3
			In the County of Cambridgeshire	New Bridge Lane (public highway)	Access to the area shown coloured orange and marked A6 on sheet 1 of the access and public rights of way plan to the extent that such access is or will be located within the public highway.	

Location	Request	Rationale	Summary of Cha	nge		Relevant doc version
			In the County of Cambridgeshire	New Bridge Lane (public highway)	Access to the area shown coloured orange and marked A7 on sheet 1 of the access and public rights of way plan to the extent that such access is or will be located within the public highway	
Schedule 6 - Streets subject to		Clarification	(1) Location	(2) Street	(3) Description of relevant part of access	Rev 3
street works - Table 5	•		In the County of Cambridgeshire	Algores Way (private street)	Access to the area shown coloured yellow between the area shown coloured orange and marked A3 to the extent that such access is or will be located outside the public highway and the area shown coloured orange and marked A5 on sheet 1 of the access and public rights of way plan	
			In the County of Cambridgeshire	Algores Way (private street)	Access to the area shown coloured orange and marked A4 on sheet 1 of the access and public rights of way plan	

Location	Request	Rationale	Summary of Cha	nge		Relevant doc version
			In the County of Cambridgeshire	New Bridge Lane (public highway)	Access to the area shown coloured orange and marked A6 on sheet 1 of the access and public rights of way plan to the extent that such access is or will be located outside of the public highway	
			In the County of Cambridgeshire	New Bridge Lane (public highway)	Access to the area shown coloured orange and marked A7 on sheet 1 of the access and public rights of way plan to the extent that such access is or will be located outside of the public highway	
			In the County of Cambridgeshire	New Bridge Lane (public highway)	Access to the area shown coloured orange and marked A8on sheet 1 of the access and public rights of way plan to the extent that such access is or will be located outside of the public highway	
Schedule 6 Streets subject t	- CCC	Clarification	(1) Location	(2) Street	(3) Description of relevant part of access	Rev 3
street works Table 6	-		In the County of Cambridgeshire	Weasenham Lane (public highway)	Access to the area shown coloured orange and marked A1 on sheet 2 of the access and public rights of way plan	

Location	Request	Rationale	Summary of Cha	nge		Relevant doc version
			In the County of Cambridgeshire	Weasenham Lane (public highway)	Access to the area shown coloured orange and marked A2 on sheet 2 of the access and public rights of way plan	
			In the County of Cambridgeshire	New Bridge Lane (public highway)	Access to the area shown coloured orange and marked A9 on sheet 1 of the access and public rights of way plan	
			In the County of Cambridgeshire	New Drove (public highway)	Access to the area shown coloured orange and marked A10 on sheet 1 of the access and public rights of way plan	
			In the County of Cambridgeshire	New Bridge Lane (public highway)	Access to the area shown coloured orange and marked A11 on sheet 1 of the access and public rights of way plan	
			In the County of Norfolk	Broadend Road (public highway)	Access to the area shown coloured orange and marked A12 on sheet 4 of the access and public rights of way plan	
Schedule 7	 Applicant 	Correction	Heading:			Rev 3
					OR RESTRICTION OF PUBLIC RIGHTS OF	

120 Schedule of	Onlanges					
Location	Request	Rationale	Summary of Ch	nange		Relevant doc version
public rights of way						
Schedule 7 – Temporary prohibition or restriction of the use of	CCC	Clarification	(1) Area	(2) Street subject to temporary prohibition or restriction of use	(3) Extent of temporary prohibition or restriction of use of streets	Rev 3
streets or public rights of way			In the County of Cambridgeshire and the County of Norfolk	A47 (public highway)	Temporary stopping up of the extent of the A47 shown coloured light purple and hatched blue on the access and public rights of way plan	
			In the County of Cambridgeshire	Algores Way (private street)	Temporary stopping up of the extent of Algores Way shown coloured yellow and hatched blue on the access and public rights of way plan	
			In the County of Norfolk	Broadend Road (public highway)	Temporary stopping up of the extent of Broadend Road shown coloured light green and hatched blue on the access and public rights of way plan	
			In the County of Cambridgeshire	Cromwell Road (public highway)	Temporary stopping up of the extent of Cromwell Road shown coloured pink and hatched blue on the access and public rights of way plan	
			In the County of Norfolk	Elm High Road (public highway)	Temporary stopping up of the extent of Elm High Road shown coloured turquoise and hatched	

Location	Request	Rationale	Summary of CI	hange		Relevant doc version
					blue on the access and public rights of way plan	
			In the County of Cambridgeshire	New Drove (public highway)	Temporary stopping up of the extent of New Drove shown coloured dark green and hatched blue on the access and public rights of way plan	
			In the County of Cambridgeshire	New Bridge Lane (public highway)	Temporary stopping up of the extent of New Bridge Lane shown coloured blue and hatched blue on the access and public rights of way plan	
			In the County of Cambridgeshire	Salters Way (public highway)	Temporary stopping up of the extent of Salters way shown coloured dark purple and hatched blue on the access and public rights of way plan	
			In the County of Cambridgeshire	Weasenham Lane (public highway)	Temporary stopping up of the extent of Weasenham Lane shown coloured red and hatched blue on the access and public rights of way plan	
Schedule 8 – Land in which only new rights etc. may be acquired	ExA	Correction	SCHEDULE	8	Article <mark>24</mark> 25	Rev 3
Schedule 8 – Land in which	CCC	Amendments to the Land Plans	13/1a, 15/1a, 16/1a(i), 16/1a		Rights to install, retain, use, maintain, inspect, alter, remove, refurbish,	Rev 3

Location	Request	Rationale	Summary of Change		Relevant doc version
only new rights etc. may be acquired - Table 8 - Row 7		were requested by CCC's to reflect that the extent of their interest does not extend beyond the pavement of Weasenham Lane. The Land Plans and Book of Reference submitted at Deadline 3 have been amended and consequential amendments have been made to Schedule 8.	16/1b(ii), 16/2a, 16/3a, 16/4a, 16/5a, 17/1a	reconstruct, replace, protect and improve combined heat and power equipment (including but not limited to steam and condensate pipes, pipe racks, supports, pipe runs, valving, electrical supply cables and associated telemetry, vertical expansion loops, pipe bridges and other ancillary apparatus) and any other works as necessary together with the right to fell, trim or lop trees and bushes which may obstruct or interfere with the said combined heat and power equipment and other ancillary apparatus Rights to pass and repass on foot, with or without vehicles, plant and machinery (including any temporary surface) for all purposes in connection with the construction, use, maintenance and decommissioning of the authorised development Rights to install, execute, implement, retain, repair, improve, renew, remove, relocate and plant trees, woodlands, shrubs, hedgerows, seeding, landscaping and other ecological measures together with the right to maintain, inspect and replant such trees, shrubs, hedgerows, landscaping and other ecological measures and the right to pass and repass on foot, with or without	

Location	Request	Rationale	Summary of Change	Relevant doc version
			vehicles, plant and machinery for all purposes in connection with the implementation and maintenance of landscaping and ecological mitigation or enhancement works Rights to install, retain, use, maintain, inspect, alter, remove, refurbish, reconstruct, replace, protect and improve security fencing, gates, boundary treatment, public rights of way and any other ancillary apparatus and any other works as necessary Restrictions on erecting buildings or structures, altering ground levels, planting trees or carrying out operations or actions (including but not limited to blasting and piling) which may obstruct, interrupt, or interfere with the exercise of the rights or damage the authorised development	
Schedule 11 – Paragraph 59	Internal Drainage Board	Correction	59. Without limiting paragraph 58, the requirements which the Board may make under that paragraph include conditions requiring the undertaker at its own expense to construct such protective works, whether temporary or permanent, during the construction of the specified work (including the provision of flood banks, walls or embankments or other new works and the strengthening, repair or renewal of existing banks, walls or embankments) as are reasonably necessary— (a) to safeguard any drainage work against damage; or	Rev 3

	· ·			N.
Location	Request	Rationale	Summary of Change	Relevant doc version
			(b) to secure that its efficiency for flood defence purposes is not impaired and that the risk of flooding is not otherwise increased, <i>[line break added]</i> by reason of any specified work.	
Schedule 11 – Paragraph 60	Internal Drainage Board	Correction	60.—(1) Subject to sub–paragraph (2), any specified work, and all protective works required by the Board under paragraph 59, must be constructed— (a) without unreasonable delay in accordance with the plans approved or deemed to have been approved or settled under this Part; and (b) to the reasonable satisfaction of the Board, [line break added] and an officer of the Board is entitled to give such notice as may be reasonably required in the circumstances to watch and inspect the construction of such works.	Rev 3
Schedule 11 – Paragraph 63	Internal Drainage Board	Amendments to protective provisions by IDBs	63.—(1) Without limiting the other provisions of this Part, the undertaker must compensate the Board in respect of all claims, demands, proceedings, costs, damages, expenses or loss that may be made or taken against, reasonably recovered from or incurred by the Board by reason of— (a) any damage to any drainage work so as to impair its efficiency for the purposes of flood defence; (b) any raising or lowering of the water table in land adjoining the authorised development or any sewers, drains and watercourses; or (c) any flooding or increased flooding of any such land [line break added]	Rev 3

Location	Request	Rationale	Summary of Change	Relevant doc version
			which is caused by, or results from, the construction of the specified work or any act or omission of the undertaker, its contractors, agents or employees whilst engaged upon the specified work.	
Schedule 11 – Paragraph 65	Applicant	Amendment to reflect change in Government department name	colinary dispute settles in the direction and the Beard and	Rev 3
Schedule 11 – Part 8 – Paragraph 82	Network Rail	Correction	"Network Rail" means Network Rail Infrastructure Limited (company number 02904587, whose registered office is at 4 Eversholt Street, London NW1 2DN Waterloo General Office, London, SE1 8SW) and any associated company of Network Rail Infrastructure Limited which holds property for railway purposes, and for the purpose of this definition "associated company" means any company which is (within the meaning of section 1159 of the Companies Act 2006) the holding company of Network Rail Infrastructure Limited, a subsidiary of Network Rail Infrastructure Limited or another subsidiary of the holding company of Network Rail Infrastructure Limited and any successor to Network Rail Infrastructure Limited's railway undertaking;	Rev 3

							- V -
Location	Request	Rationale	Summary of Chan	ge			Relevant doc version
Schedule 12 – Paragraph 2	Relevant planning authority	Amendments to timescales requested by relevant planning authorities at ISH2	2.—(1) Where an authority for any corequirement (including of part of a requirement the undertaker of the of nine (9) twelve (1)	Rev 3			
Schedule 12 – Paragraph 3(3)	Relevant planning authority	Amendments to timescales requested by relevant planning authorities at ISH2	(3) If the provision gethat consultation we relevant authority me consultee within application, and mu any further information within five 15 busing any event within fe application or such the undertaker and	Rev 3			
Schedule 13 – Documents and plans to be certified – Table 10	Applicant	Consequential amendments as a result of document updates and additional definitions.	(1) Document name access and public rights of way plans book of reference	(2) Document reference 2.4	(3) Revision number 2 4	(4) Date March 2023 April 2023 June 2022	Rev 3
		deminions.	carbon capture and export readiness reserve space plan	10.7	1	April 2023 March 2023	
			combined heat and power statement	7.6	1	June 2022	

M	N
Releva doc	nt

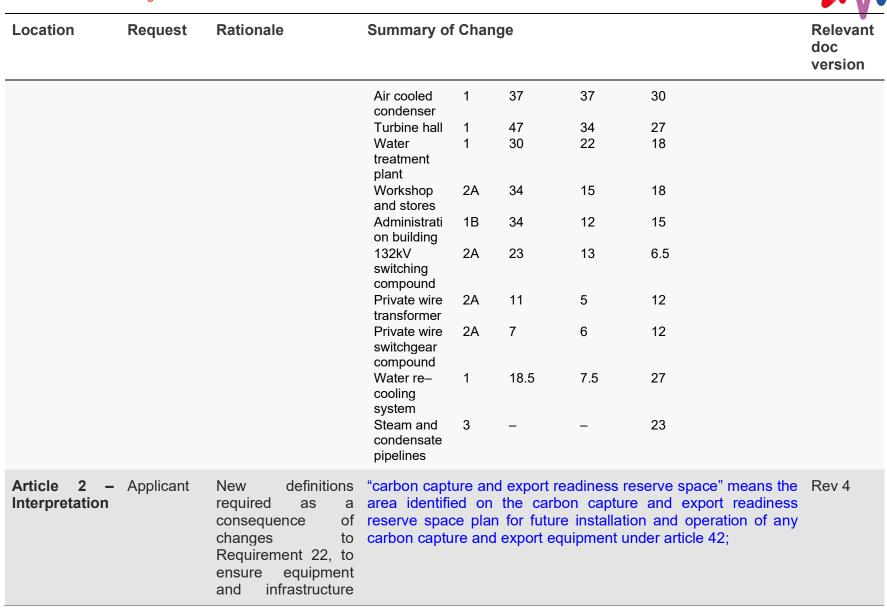
Location	Request	Rationale	Summary of Chan	ge			Relevant doc version
			design and access statement	7.5	1	June 2022	
			environmental statement	6.1, 6.2	1	June 2022	
			environmental statement figures	6.3	2	March 2023	
			environmental statement appendices	6.4	2	March 2023	
			flood risk assessment	6.4 (ES Appendix 12A)	1	June 2022	
			land plans	2.2	23	March 2023 April 2023	
			outline biodiversity net gain strategy	6.4 (ES Appendix 11M)	3	April 2023	
			outline construction environmental management plan	7.12	23	March 2023 April 2023	
			outline construction traffic management plan	6.4 (ES Appendix 6A)	2-3	March 2023 April 2023	
			outline decommissioning plan				
			outline drainage strategy	6.4 (ES Appendix 12F)	2	March 2023	
			outline employment and skills strategy	7.8	1	June 2022	
			outline fire prevention plan	7.10	1	June 2022	

Location	Request	Rationale	Summary of Chan	ge			Relevant doc version
			outline flood emergency management plan	7.9	2	March 2023	
			outline landscape and ecology strategy	6.3 (ES Figure 3.14)	1	June 2022	
			outline landscape and ecology management plan	7.7	4 2	June 2022 April 2023	
			outline lighting strategy	6.4 (ES Appendix 3B)	12	June 2022 April 2023	
			outline local air quality monitoring strategy	9.21	1-2	March 2023 April 2023	
			outline odour management plan	7.11	2	March 2023	
			outline operational noise management plan	6.4 (ES Appendix 7D)	23	March 2023 April 2023	
			outline operational traffic management plan	7.15	2 -3	March 2023 April 2023	
			outline operational travel plan	6.4 (ES Appendix 6C)	1	June 2022	
			works plans	2.3	1 2	June 2022 April 2023	
Schedule 14 - Maximum and Minimum		Added to secure compliance with the air quality chapter of	MAXIMUM AND MINIMUM DESIGN PARAMETERS				
Design Parameters		the ES	(1) (2)	(3)	(4)	(5) (6)	-

M	N
Releva	nt

Location	Request	Rationale	Summary of Change						Relevant doc version
			Element of authorised development	Work No.	Maximum length (metres)	Maximum width (metres)	Maximum height (metres) (above finished floor level of 3.0m AOD)	Minimum height (metres) (above finished floor level of 3.0m AOD)	
			Gatehouse / weighbridge	2A	9.5	2.4	3	,	
			Tipping hall	1	58.5	38	18.5		
			Fire water tank	2A		16	10		
			Fire water pump building	2A	12.5	9.5	5.5		
			Waste bunker building	1	102	37	38.5		
			Tipping bunker	1	-	-	-14		
			Main waste bunker	1	-	-	-14		
			Boiler house building	1	55	47.6	52		
			Loading area (a)	1	12.2	12.2	12		
			APCr silos	1	33.3	12.2	37		
			Loading area (b)	1	12.2	12.2	12		

Location	Request	Rationale	Summary of	Summary of Change					
			Air pollution control building	1	33.2	28.6	37		
			Induced draft fans building	1	10	10	12		
			Chimneys	1A	_	3.2	90	84	
			CEMS platform	1A	_	-	18		
			Switchgear building north	1	35.2	10	35		
			Switchgear building south	1	12.4	10	18		
			IBA enclosure east	1	14	11	12		
			IBA enclosure west	1	11	6	12		
			Diesel tanks and urea tanks building	1	25.9	9.1	35		
			Compressed air station	1	13	8	10		
			Main transformer	2A	11	6	12		
			Emergency diesel generator	1	13.5	5.5	12		



	Onlanges			N.
Location Request		Rationale	Summary of Change	Relevant doc version
		required to install carbon capture is included in the authorised development as constructed		
Article 2	Applicant	New definitions required as a consequence of changes to Requirement 25, to ensure equipment and infrastructure required to install the combined heat and power connection is included in the authorised development as constructed	the document of that name identified in Table 10 of Schedule 13 and which is certified by the Secretary of State as the combined heat and power embedded design measures for the purposes of this Order under article 42;	
Article 2	Applicant	Correction	"CHP combined heat and power statement" means the document of that name identified in Table 10 of Schedule 13 and which is certified by the Secretary of State as the CHP combined heat and power statement for the purposes of this Order under article 42;	Rev 4
Article 2	Applicant and Cambridge	New definition required to give effect to new	"waste area 2 plan" means the document of that name identified in Table 10 of Schedule 13 and which is certified by the Secretary	Rev 4

	•			V V
Location	Request	Rationale	Summary of Change	Relevant doc version
	shire County Council (CCC)	Requirement 29 as to the geographical origins of waste	of State as the waste area 2 plan for the purposes of this Order under article 42;	
Article 13 - Temporary prohibition or restriction of use of streets and public rights of way	Examining Authority	street or public right	(7) If the undertaker uses any street or public right of way as a temporary working site under this article the undertaker must restore the street or public right of way to the reasonable satisfaction of the street authority.	Rev 4
Article 14 – Use of private roads		Drafting added in accordance with the ExA's request.	14.—(1) The undertaker may use any private road within the Order limits for the passage of persons or vehicles (with or without materials, plant and machinery) for the purposes of, or in connection with, the construction, or maintenance, operation or decommissioning of the authorised development.	Rev 4
Article 17 – Traffic regulation measures	Examining Authority	Amended at the request of the Examining Authority. The provision proposed by the ExA has been amended to ensure that traffic signs and signals can be placed sufficiently in advance of the	17.—(1) Subject to the provisions of this article and the consent of the traffic authority in whose area the road concerned is situated, the undertaker may, in so far as may be expedient or necessary for the purposes of or in connection, or in consequence of, with the construction, maintenance and operation of the authorised development— (a) permit, prohibit or restrict the stopping, parking, waiting, loading or unloading of vehicles on any road; (b) make provision as to the direction or priority of vehicular traffic on any road; (c) permit, prohibit or restrict the use of any road;	Rev 4

on Request Rationale		Summary of Change	Relevant doc version
	works to the highway that traffic may be safely managed.	(d) permit, prohibit or restrict vehicular access to any road; (e) revoke, amend or suspend in whole or in part any order made, or having effect as if made under the 1984 Act; and (f) determine that no person is to drive any motor vehicle at a speed exceeding 30 miles per hour along the length of road known as New Bridge Lane and shown coloured blue on the access and public rights of way plans; and (g) temporarily place traffic signs and signals in the extents of the road specified in column 3 of Part of Schedule 7 (temporary prohibition or restriction of the use of streets or public rights of way), and the placing of those traffic signs and signals is deemed to have been permitted by the traffic authority for the purposes of section 65 of the 1984 Act and the Traffic Signs Regulations and General Directions 2016(a) either at all times or at times, on days or during such periods as may be specified by the undertaker. Footnote: (a) S.I. 2016/362.	
Examining Authority	Amended at the request of the ExA.	(d) a power under paragraph (4)(b) to enter and take possession of land,	Rev 4
Examining Authority	request of the ExA	authorised development	Rev 4
	Examining Authority Examining	Examining Amended at the request of the ExA. Examining Amended at the request of the ExA.	works to the highway that traffic may be safely managed. (d) permit, prohibit or restrict vehicular access to any road; (e) revoke, amend or suspend in whole or in part any order made, or having effect as if made under the 1984 Act; and (f) determine that no person is to drive any motor vehicle at a speed exceeding 30 miles per hour along the length of road known as New Bridge Lane and shown coloured blue on the access and public rights of way plans;; and (g) temporarily place traffic signs and signals in the extents of the road specified in column 3 of Part of Schedule 7 (temporary prohibition or restriction of the use of streets or public rights of way), and the placing of those traffic signs and signals is deemed to have been permitted by the traffic signs Regulations and General Directions 2016(a) either at all times or at times, on days or during such periods as may be specified by the undertaker. Footnote: (a) S.I. 2016/362. Examining Amended at the request of the ExA and to correct a typo. Amended at the request of the ExA and to correct a typo. Amended at the request of the ExA and to correct a typo. Temporary use of land for carrying-out the construction of the authority of the propagation of the carrying-out the construction of the authorised development and to correct a typo.

			_ V
Request	Rationale	Summary of Change	Relevant doc version
		[] (12) Nothing in this article prevents the taking of temporary possession more than once in relation to any land specified in Schedule 8 10. References to article 32 throughout the draft DCO have also been updated to reflect the change in the name of this article.	
Applicant and CCC	BNG Requirement have been agreed with CCC, to include that a minimum of 10% BNG is provided by the Proposed Development, the	until a biodiversity net gain strategy has been submitted to and approved by the relevant planning authority, in consultation with the relevant statutory nature conservation body. (2) The biodiversity net gain strategy must include details of how the strategy will secure a minimum of 10% biodiversity net gain, calculated using the biodiversity metric 3.0 published by Natural England in July 2021 or such other biodiversity metric approved by the relevant planning authority in consultation with the relevant	Rev 4
CCC	Additional details to be included in the waste hierarchy scheme have been agreed with CCC, in order to ensure the	(2) The waste hierarchy scheme must include details of— (a) operational procedures that seek to ensure that waste suitable for recycling and reuse is not received at the authorised development. These procedures are to be annually reviewed and, where practicable, improved;	Rev 4
	Applicant and CCC	Applicant and CCC BNG Requirement have been agreed with CCC, to include that a minimum of 10% BNG is provided by the Proposed Development, the calculation metric, and that the BNG may be delivered onsite and offsite. CCC Additional details to be included in the waste hierarchy scheme have been agreed with CCC, in	[] (12) Nothing in this article prevents the taking of temporary possession more than once in relation to any land specified in Schedule 8 10. References to article 32 throughout the draft DCO have also been updated to reflect the change in the name of this article. Applicant and CCC BNG Requirement have been agreed with CCC, to include that a minimum of 10% BNG is provided by the relevant planning authority, in consultation with the relevant statutory nature conservation body. (2) The biodiversity net gain strategy must include details of how the strategy will secure a minimum of 10% biodiversity net gain, calculated using the biodiversity metric 3.0 published by Natural England in July 2021 or such other biodiversity metric approved by the relevant planning authority in consultation with the relevant statutory nature conservation body, during the operation of the authorised development including onsite and offsite measures and be substantially in accordance with the outline biodiversity net gain strategy. (3) The biodiversity net gain strategy must be implemented as approved under sub-paragraph (1). CCC Additional details to be included in the waste hierarchy scheme must include details of— (a) operational procedures that seek to ensure that waste waste hierarchy scheme have been agreed with CCC, in where practicable, improved;

TIT Concadic of	3			V
Location Request		Rationale	Summary of Change	Relevant doc version
			(b) a record of the tonnages of any waste identified by the undertaker prior to tipping at the authorised development and rejected as it was identified as being suitable for recycling, reuse or both; (c) a record of tonnages of waste considered suitable for recycling, reuse or both that has been diverted further up the waste hierarchy by persons who also send waste to be processed at the authorised development, as far as practicable; (d) a record to be kept of how these procedures have been regularly reviewed (on an annual basis at a minimum), what changes were made, and how these have reduced the amount of waste potentially suitable for recycling and reuse being processed at the authorised development; (a)(e) how waste transfer notes and weighbridge data detailing the sources of the residual waste will be collected and retained; (b)(f) the types of waste and permitted EWC codes to be accepted at the authorised development as specified by the Environmental Permit; (e)(g) how waste delivered to the authorised development will be checked to ensure compliance with the permitted EWC codes; (d)(h) arrangements for ensuring that commercial suppliers deliver only those EWC codes which are permitted; and (e)(i) records are to be kept for the purposes of demonstrating compliance with the waste hierarchy scheme and for allowing inspection of such records by the relevant planning authority.	
Schedule 2 - Requirements - Paragraph 22 - Carbon	address	added within this	22.—(1) Prior to the date of final commissioning, the undertaker must demonstrate to the relevant planning authority that it has constructed Work No. 1 in accordance with the carbon capture and export embedded design measures.	Rev 4

Location	ion Request Rationale		Summary of Change	Relevant doc version	
capture and export readiness reserve space	raised at ISHs	design and construction of the authorised development includes embedded design measures that are necessary to enable carbon capture and export apparatus to be easily connected to the authorised development in the future.	Subsequent sub-paragraphs have been renumbered accordingly.		
Schedule 2 – Requirements – Paragraph 25 – Combined heat and power	address concerns		25.—(1) Prior to the date of final commissioning, the undertaker must demonstrate to the relevant planning authority that it has constructed Work No. 1 in accordance with the combined heat and power embedded design measures. Subsequent sub-paragraphs have been renumbered accordingly.	Rev 4	

40 Schedule of Changes					
Location	Request	Rationale	Summary of Change	Relevant doc version	
		authorised development to demonstrate the deliverability of CHP			
Schedule 2 - Requirements - New Paragraph 29 - Origin of Waste		ensure the authorised development complies with the proximity principle. This requirement gives priority to the local area, requiring 17.5%t of waste to originate from within 75km of the authorised development. The requirement then ensures that at least 80% of the waste originates from within the Study	29.—(1) Not less than 17.5% of the waste processed at the authorised development per operational year must originate from within Waste Area 1 unless otherwise agreed by the relevant planning authority. Waste originating outside of Waste Area 1 and then transported to a waste loading point located in Waste Area 1 is not considered to have originated in Waste Area 1. (2) Not less than 80% of the waste processed at the authorised development per operational year must originate from Waste Area 1 and Waste Area 2 unless otherwise agreed by the relevant planning authority. Subject to sub-paragraph (1), waste transported into Waste Area 2 to a waste loading point is considered to have originated in Waste Area 2. (3) No more than 20% of the waste processed at the authorised development per operational year must originate from outside of Waste Area 1 and Waste Area 2 unless otherwise agreed by the relevant planning authority. Waste sent direct to the authorised development from a location that is not located in either Waste Area 1 or Waste Area 2 will be deemed to originate from outside of Waste Area 2. (4) The maximum tonnage of waste received from any one waste	Rev 4	

Location Request	Rationale	Summary of Change	Relevant doc version
		(5) From the date of final commissioning of the authorised development until the authorised development has been decommissioned in accordance with requirement 28 (unless otherwise agreed by the relevant planning authority), the undertaker must maintain a written record, retained at the authorised development, of the quantities and origin of the waste treated by the authorised development for each operational year. (6) From the date of final commissioning until the authorised development has been decommissioned in accordance with requirement 28 (unless otherwise agreed by the relevant planning authority), on or prior to 1 February each year, the undertaker must provide to the relevant planning authority a report for the proceeding operational year (the "Waste Catchment Report"). The Waste Catchment Report must identify— (a) the waste throughput of the authorised development including the total tonnage of waste processed at the authorised development for the operational year; (b) waste catchment including as far as it is reasonably practicable to audit, the waste area for each waste loading point for waste processed at the authorised development for the operational year, separately totalling tonnages received from waste area 1, waste area 2 and outside of waste area 2; and (c) the total annual tonnage processed at the authorised development from each waste planning authority for the operational year. (7) The relevant planning authority can request an interim Waste Catchment Report at any time for the preceding 12 month period. The undertaker must submit an interim Waste Catchment Report	

	J					V
Location	Request	Rationale	Summary of Ch	ange		Relevant doc version
			request. The intermonth period er request was ma undertaker unle authority. (8) In this paragram operational year December, incluate "throughput" made authorised develowante area 1" rand sprid reference "waste area 2" mand "waste loading loaded onto a vedevelopment. (9) In paragraph for each waste administrative area area area area area area area ar	erim Waste Catchmending on the last date addedouble the relevant as otherwise agreed aph— ar" means the period sive; the area of the tonnage of the lopment; the area show the area show a point" means the lopment of the last date of the lopment of the last date of the las	cation where the waste is ent directly to the authorised neans the areas or locations ggregated to the smallesting but not limited to county,	
Schedule 4 - Streets subject to	Applicant, in response	The extent of the works to Algores Way that are	(1) Area	(2) Street subject to alteration of layout	(3) Description of alteration	Rev 4
permanent alteration of layout	to commets from the	authorised by the DCO, and not subject to the consent of the	In the County of Cambridgeshire	Algores Way (private street)	Permanent alteration of layout to the extent of Algores Way shown as Work No. 4A on the works	

Location	Request	Rationale	Summary of Change			Relevant doc version
	Examining Authority	landowner, has been limited to the new access under Work No. 4a. This will ensure that any works that the undertaker may carry out to that part of Algores Way that is used by business owners is carried out with the consent of, and to the satisfaction of, the landowner.			plan and located within that area coloured yellow on the access and public rights of way plan including carriageway and footway widening and highway alteration works	
Schedule 6 - Access	CCC	Amendments made to distinguish between the parts of an access that is within the public highway and the part that is located outside of the public highway	(1) Location In the County of Cambridgeshire	(2) Street Weasenham Lane (public highway)	(3) Description of relevant part of access Access to the area shown coloured orange and marked A1 on sheet 2 of the access and public rights of way plan to the extent that such access is or will be located within the public highway	Rev 4

Location	Request	Rationale	Summary of Change			Relevant doc version
			In the County of Cambridgeshire	Weasenham Lane (public highway)	Access to the area shown coloured orange and marked A2 on sheet 2 of the access and public rights of way plan to the extent that such access is or will be located within the public highway	
			In the County of Cambridgeshire	New Bridge Lane (public highway)	Access to the area shown coloured orange and marked A8 on sheet 1 of the access and public rights of way plan to the extent that such access is or will be located within the public highway	
			In the County of Cambridgeshire	New Bridge Lane (public highway)	Access to the area shown coloured orange and marked A6 on sheet 1 of the access and public rights of way plan to the extent that such access is or will be located within the public highway.	
			In the County of Cambridgeshire	New Bridge Lane (public highway)	Access to the area shown coloured orange and marked A7 on sheet 1 of the access and public rights of way plan to the extent that such access is or will be located within the public highway	

Location	Request	quest Rationale Summary of Change		Relevant doc version		
			In the County of Cambridgeshire	New Drove (public highway)	Access to the area shown coloured orange and marked A10 on sheet 1 of the access and public rights of way plan to the extent that such access is or will be located within the public highway	
			In the County of Cambridgeshire	New Bridge Lane (public highway)	Access to the area shown coloured orange and marked A11 on sheet 1 of the access and public rights of way plan to the extent that such access is or will be located within the public highway	
			In the County of Cambridgeshire	Broadend Road (public highway)	Access to the area shown coloured orange and marked A12 on sheet 4 of the access and public rights of way plan to the extent that such access is or will be located within the public highway	



	le	6

(1)	(2)	(3)
Location	Street	Description of relevant part of access
In the County of Cambridgeshire	Weasenham Lane (public highway)	Access to the area shown coloured orange and marked A1 on sheet 2 of the access and public rights of way plan to the extent that such assess is or will be located outside of the public highway
In the County of Cambridgeshire	Weasenham Lane (public highway)	Access to the area shown coloured orange and marked A2 on sheet 2 of the access and public rights of way plan to the extent that such assess is or will be located outside of the public highway
In the County of Cambridgeshire	New Bridge Lane (public highway)	Access to the area shown coloured orange and marked A9 on sheet 1 of the access and public rights of way plan to the extent that such assess is or will be located outside of the public highway
In the County of Cambridgeshire	New Drove (public highway)	Access to the area shown coloured orange and marked A10 on sheet 1 of the access and public rights of way plan to the extent that such assess is or will be located outside of the public highway

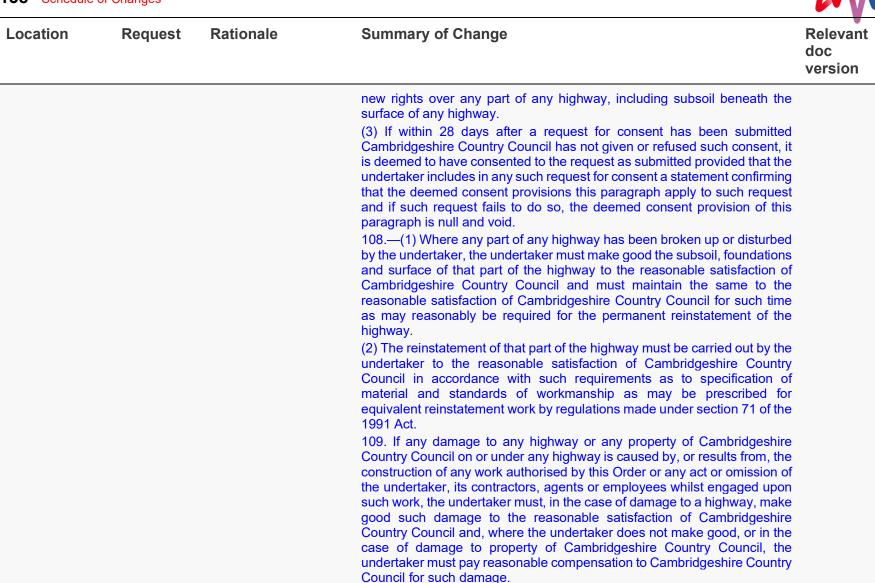
Location	Request	quest Rationale	Summary of Ch	nange		Relevant doc version
			In the County of Cambridgeshire	New Bridge Lane (public highway)	Access to the area shown coloured orange and marked A11 on sheet 1 of the access and public rights of way plan to the extent that such assess is or will be located outside of the public highway	
			In the County of Norfolk	Broadend Road (public highway)	Access to the area shown coloured orange and marked A12 on sheet 4 of the access and public rights of way plan to the extent that such assess is or will be located outside of the public highway	
Schedule 11 – Protective Provisions – Part 6 – For the protection of internal drainage board	Applicant and Internal Drainage Boards (IDB)	Various updates to the protective provisions at the request of the IDBs. These amendments are currently being considered by the IDBs and are subject to final agreement, but have been included as the	make under that p its own expense to permanent, during provision of strike works and the stre embankments) as [] [60(5)] (b) the underta	paragraph include cond o construct such protect of the construction of t plates, flood banks, was engthening, repair or re- are reasonably necess	quirements which the Board may litions requiring the undertaker at stive works, whether temporary or he specified work (including the alls or embankments or other new enewal of existing banks, walls or sary— onable steps to relocate Work No. ation of strike plates if Work No. 7	Rev 4

Location Request		Rationale	Summary of Change	Relevant doc version
		Applicant considers it appropriate to demonstrate the progress being made.	or 8 is relocated below the new culvert and within the timescale advised to the Board. [] 62.—(1) The undertaker must compensate the Board in respect of all costs, charges and expenses that the Board may reasonably incur, have to pay or may sustain— (a) in the examination or approval of plans and evidence under this Part; (b) in inspecting the proposed site for and construction of any specified work or any protective works required by the Board under this Part; and (c) in carrying out of any surveys or tests by the Board that are reasonably required in connection with the construction of the specified work. (2) Where the Board notifies the undertaker that it intends to replace a culvert that is crossed by Work No. 7 or 8, and the replacement of the culvert will not require the relocation of Work No. 7 or 8 under paragraph 60(6), the undertaker must compensate the Board in respect of all additional costs, charges and expenses reasonably incurred by the Board relating to the construction or maintenance of the new culvert that are directly caused by the presence of Work No. 7 or 8 provided that this subparagraph does not apply to any such costs, charges and expenses to the extent that they are attributable to the Board failing to carry out and execute works properly with due care and attention and in a skilful and workmanlike manner. [] 65. If in consequence of the powers granted under this Order the access to any drainage work is materially obstructed, the undertaker must provide such alternative rights and means of access to such drainage work as will enable the Board to maintain or use the drainage work no less effectively than was possible before such obstruction.	

Location	Request Rationale		Summary of Change	Relevant doc version
			66.—(1) The Board and the undertaker may enter into agreements with respect to the maintenance of any drainage work located within the boundary of Work No. 2B as shown on the works plans. (2) Such an agreement may, without prejudice to the generality of subparagraph (1), contain such terms as to the nature and frequency of any maintenance works, payments and otherwise as the parties consider appropriate. 6567. Any dispute between the undertaker and the Board under this Part, unless otherwise agreed, must be determined by arbitration under article 46 (arbitration), but must be determined by the Secretary of State for Environment, Food and Rural Affairs and the Secretary of State for Energy Security and Net Zero acting jointly on a reference to them by the undertaker or the Board, after notice in writing by one to the other.	
Schedule 11 – Protective Provisions – Part 9 – For the protection of Cambridgeshi re County Council as highway authority	Applicant and CCC	New protective provisions at the request of CCC. These protective provisions are currently being considered by CCC and are subject to final agreement, but have been included as the Applicant considers it appropriate to demonstrate the progress being made.	PART 9 FOR THE PROTECTION OF CAMBRIDGESHIRE COUNTY COUNCIL AS HIGHWAY AUTHORITY 105.—(1) The following provisions of this Part of this Schedule, unless otherwise agreed in writing between the undertaker and Cambridgeshire County Council, have effect. (2) In this Part of this Schedule— "highway" means any highway of which Cambridgeshire Country Council is the highway authority; "plans" includes sections, designs, drawings, specifications, soil reports, staging proposals, programmes, calculations, methods of construction, risk assessments and details of the extent, timing and duration of any proposed occupation of any highway and "approved plans" means plans approved or deemed to be approved or settled by arbitration in accordance with the provisions of this Part of this Schedule; and "property of Cambridgeshire County Council" means any apparatus or street furniture of the highway authority affixed to or placed under any highway.	Rev 4

Location	Request	Rationale	Summary of Change	Relevant doc version
			"works" means so much of any part of the authorised development as forms part of or is intended to become a highway, or part of any such highway, or any work which could introduce water onto the highway or any work which is underneath or over the highway.	
			(3) Wherever in this Part of this Schedule provision is made with respect to the approval or consent of Cambridgeshire Country Council, that approval or consent must be in writing and subject to such reasonable terms and conditions as Cambridgeshire Country Council may require.	
			(4) In exercising the powers conferred by this Order in relation to any highway the undertaker must have regard to the potential disruption of traffic which may be caused and must seek to minimise such disruption so far as is reasonably practicable.	
			106.—(1) Before commencing the construction of, or the carrying out of any work which involves interference with a highway, the undertaker must submit to Cambridgeshire Country Council for its approval plans relating thereto, and the works must not be carried out except in accordance with the plans submitted to, and approved by, Cambridgeshire Country Council.	
			(2) If within 28 days after the plans have been submitted Cambridgeshire Country Council has not approved or disapproved them, it is deemed to have approved the plans as submitted.	
			(3) In the event of any disapproval of plans by the Cambridgeshire Country Council under paragraph (2), the undertaker shall re-submit the plans with modifications and, in that event, if Cambridgeshire Country Council has not intimated its disapproval and the grounds of disapproval within 28 days of the plans being re-submitted, it is deemed to have approved them.	
			(4) The undertaker must include in any submission made to Cambridgeshire Country Council under paragraph (1) or any re-submission under paragraph (3), a statement that the deemed approval provisions of paragraph (2) or paragraph (3) apply, as the case may be, and if the submission fails to do so, the deemed approval provision is null and void. (5) Any officer of Cambridgeshire Country Council duly appointed for the purpose of inspecting the works may at all reasonable times during the	

Location	Request	Rationale	Summary of Change	Relevant doc version
			carrying out of work and following completion of the works, on giving to the undertaker such notice as may in the circumstances be reasonable, enter upon and inspect any part of the works authorised by this Order (and such inspection may include works to be uncovered as reasonably required by the officer at the cost of the undertaker) which—	
			(a) is in, over or under any highway; or(b) which may affect any highway or any property of Cambridgeshire Country Council,	
			during the carrying out of the work, and the undertaker must give to such officer all reasonable facilities for such inspection and shall ensure that the officer is accompanied by one of its contractors, agents or employees familiar with the works, if the officer is of the opinion that the construction of the work is attended with danger to any highway or to any property of Cambridgeshire Country Council on or under any highway, the undertaker must adopt such measures and precautions as may be reasonably practicable for the purpose of preventing any damage or injury to the highway.	
			(6) In the construction of any part of the said works under a highway no part of it shall, except with the consent of Cambridgeshire Country Council, be so constructed as to interfere with the provision of proper means of drainage of the surface of the highway.	
			107.—(1) The undertaker must not alter, disturb or in any way interfere with any property of Cambridgeshire Country Council on or under any highway, or the access thereto, without the consent of the Cambridgeshire Country Council, and any alteration, diversion, replacement or reconstruction of any such property which may be necessary may be made by Cambridgeshire Country Council or the undertaker as the Cambridgeshire Country Council thinks fit, and the expense reasonably incurred by Cambridgeshire Country Council in so doing must be repaid to Cambridgeshire Country Council by the undertaker.	
			(2) The undertaker must not under the powers conferred by or under this Order without the consent of Cambridgeshire Country Council, acquire or enter upon, take or use whether temporarily or permanently or acquire any	



Location	Request	Rationale	Summary of Change	Relevant doc version
			110. The fact that any act or thing may have been done in accordance with plans approved by Cambridgeshire Country Council does not (if it was not attributable to the act, neglect or default of Cambridgeshire Country Council or of any person in its employment or its contractors or agents) exonerate the undertaker from any liability, or affect any claim for damages, under this Part or otherwise.	
			111. Cambridgeshire Country Council must use its reasonable endeavours to mitigate in whole or in part and to minimise any costs, expenses, loss, demands, and penalties to which paragraph 5 applies. If requested to do so by the undertaker, Cambridgeshire Country Council must provide an explanation of how the claim has been minimised. The undertaker is only liable under paragraph 5for claims reasonably incurred by Cambridgeshire Country Council.	
			112. On completion of the works the undertaker must seek written certification from Cambridgeshire Country Council that the works are acceptable and relevant drawings and new highway asset information shall be provided to Cambridgeshire Country Council as part of the undertaker's request for certification. Cambridgeshire Country Council shall only resume its maintenance responsibilities for the affected highways once certification under this paragraph has been issued.	
			113. Cambridgeshire Country Council must not unreasonably withhold or delay the issue of a written certification under paragraph 112. If Cambridgeshire Country Council has not given or refused such written certification within 28 days, it is deemed to have issued a written certification provided that the undertaker includes in any such request for certification a statement confirming that the deemed certification provisions this paragraph apply to such request and if such request fails to do so, the deemed certification provision of this paragraph is null and void.	
			114. On receipt of certification that completed works are acceptable under paragraph 8 above unlocking devices for the new bollards on New Bridge Lane shall be provided by the undertaker to Cambridgeshire Country Council.	

							W.
Location	Request	Rationale	Summary of Chang	ge			Relevant doc version
	115. Any difference arising between the undertaker and to Cambridgeshire Country Council under this part of this Schedule (oth than in difference as to the meaning or construction of this Part of the Schedule) shall be resolved by arbitration under article 46 (arbitration). 116. All reasonable costs incurred by Cambridgeshire Country Council under this part of this Schedule shall be paid in full by the undertaker written demand by Cambridgeshire Country Council.						er is cil
Schedule 13 – Documents and plans to	and plans to be certified –	documents linked to amendments to Requirement 22, Requirement 23, and new Requirement 29. Only new table rows are shown.	(1) Document name	(2) Document reference	(3) Revision number	(4) Date	Rev 4
be certified – Table 10			carbon capture and export embedded design measures	14.7 (Appendix B)	1	June 2023	
			combined heat and power embedded design measures	14.7 (Appendix A)	1	June 2023	
			waste area 2 plan	[tbc]	[tbc]	[tbc]	
		Please note that the waste area 2 plan will be provided at Deadline 6.					
Schedule 13 – Documents and plans to be certified –	Applicant	Added details of document version to be certified.	outline decommissioning plan	12.4	1	May 2023	Rev 4
Table 10							
Schedule 15 – Arbitration Rules	Examining Authority	Removal of 'and/or' from drafting.	[] 4. []				Rev 4

161 Schedule of Changes

Location	Request	Rationale	Summary of Change	Relevant doc version
			(9) If a party fails to comply with the timetable, procedure or any other direction then the arbitrator may continue in the absence of a party or submission or document, and may make a decision on the information before them attaching the appropriate weight to any evidence submitted beyond any timetable or in breach of any procedure and/or direction or both.	
			5. [] (3) Any time limits fixed in accordance with this procedure or by the arbitrator may be varied by agreement between the parties, subject to any such variation being acceptable to and approved by the arbitrator. In the absence of agreement, the arbitrator may vary the timescales and/or procedure or both—	

